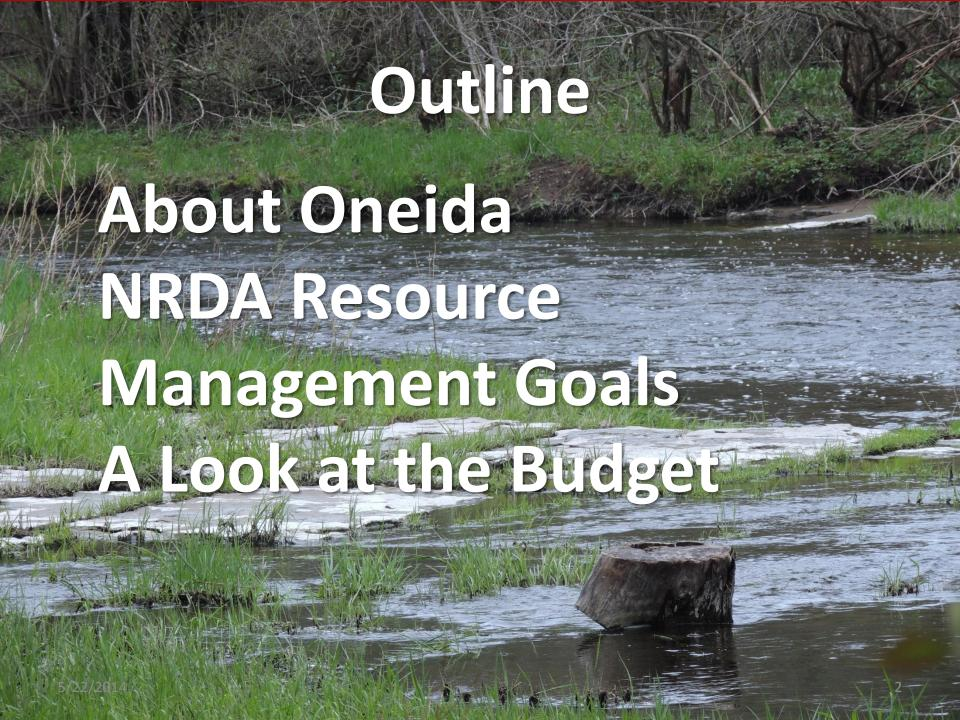


DOI/NRDAR National Workshop

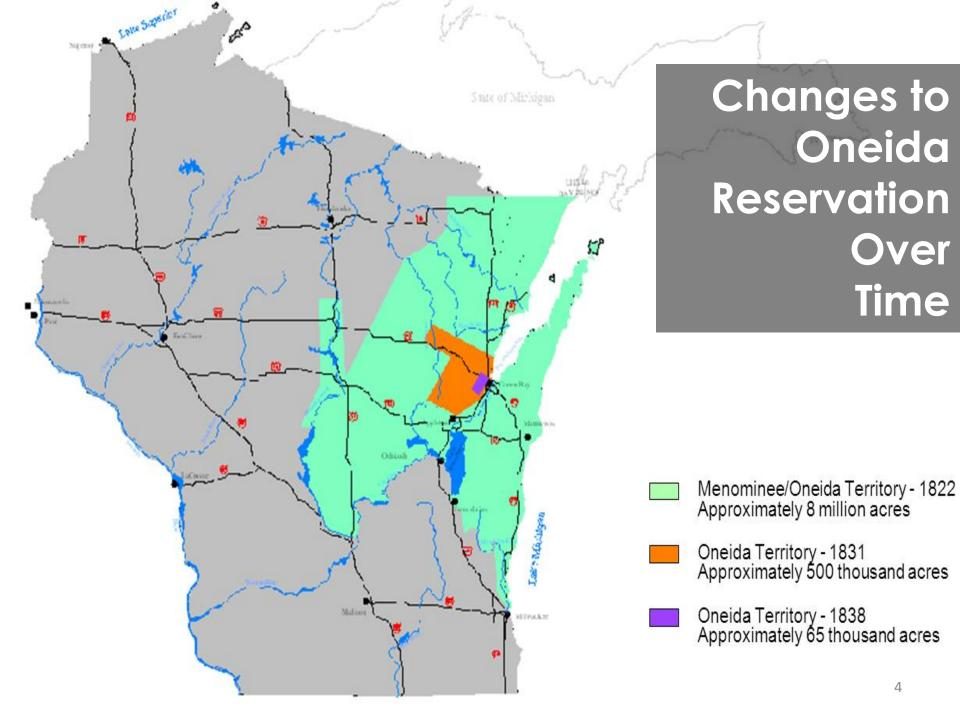
Daniel Brooks, Tribal Forester

April 30, 2014

Latiw<tsya>nik&=lale> They Protect the Ed WWW.ONEIDANATION.ORG/ENVIRONMENTAL

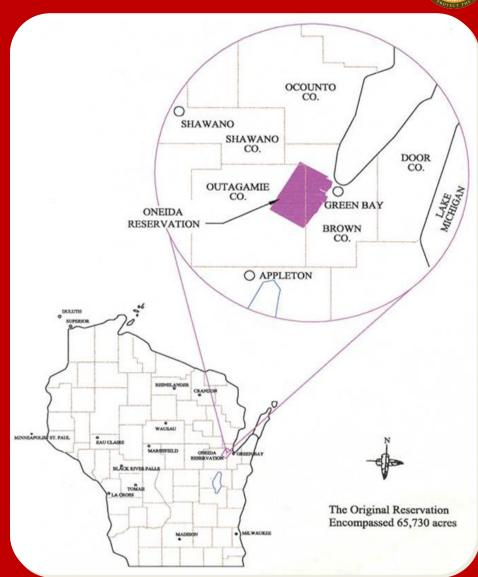




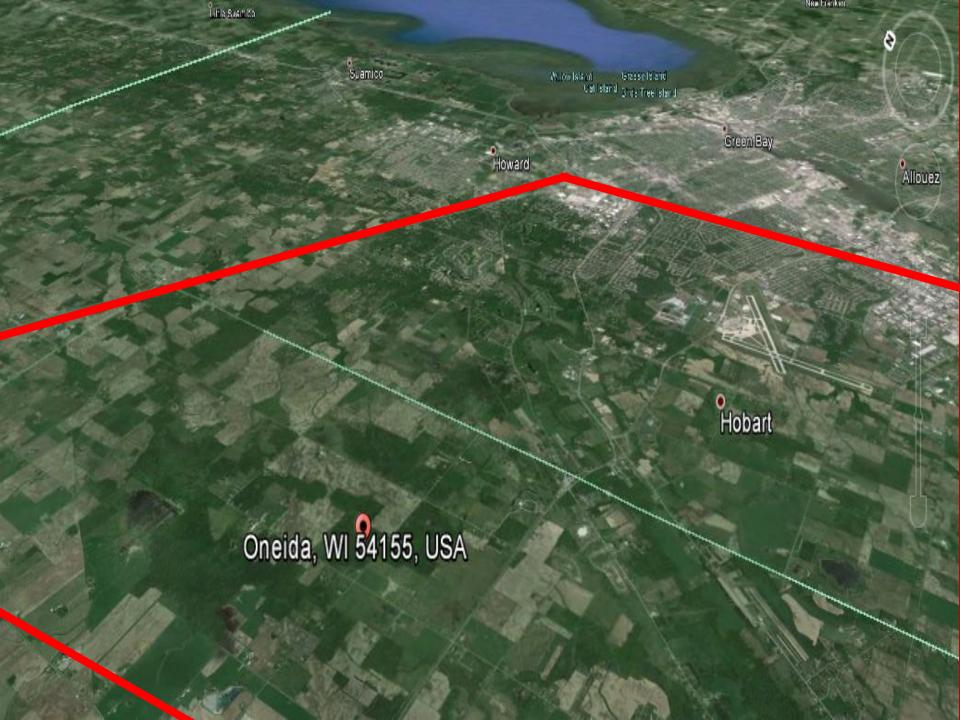




- Oneida Reservation is about 65,400 acres (approximately 100 square miles)
- Tribe currently owns 40% of the land base
- 16,000 members, over 7000 tribal members live on or near the Reservation (2010)
- Multi-jurisdictional issues-Counties, Cities, Villages, and Towns within the Reservation

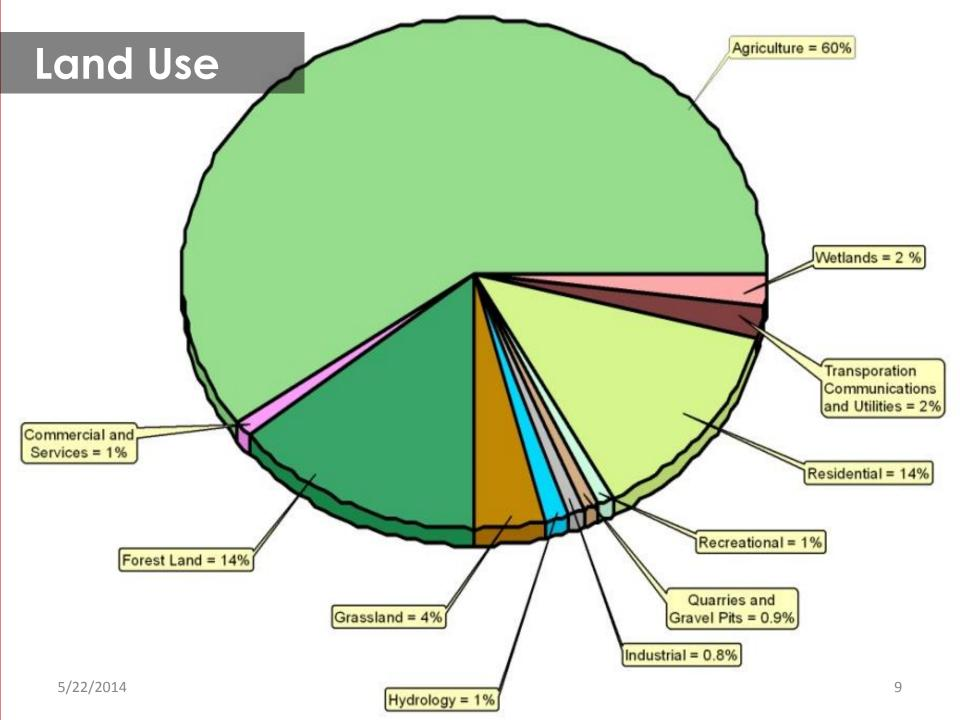


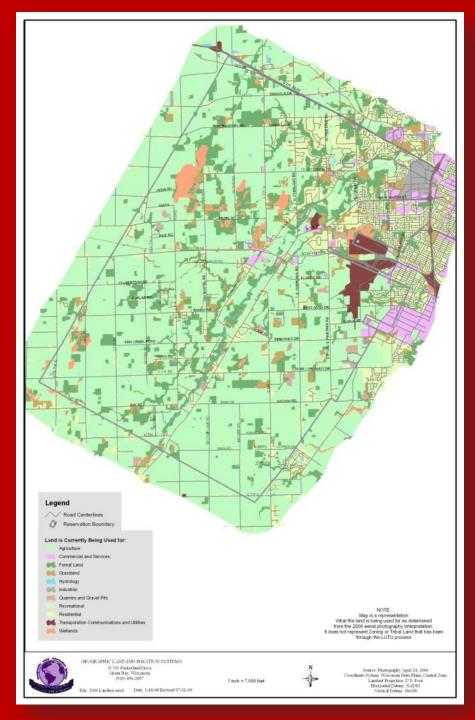
5/22/2014













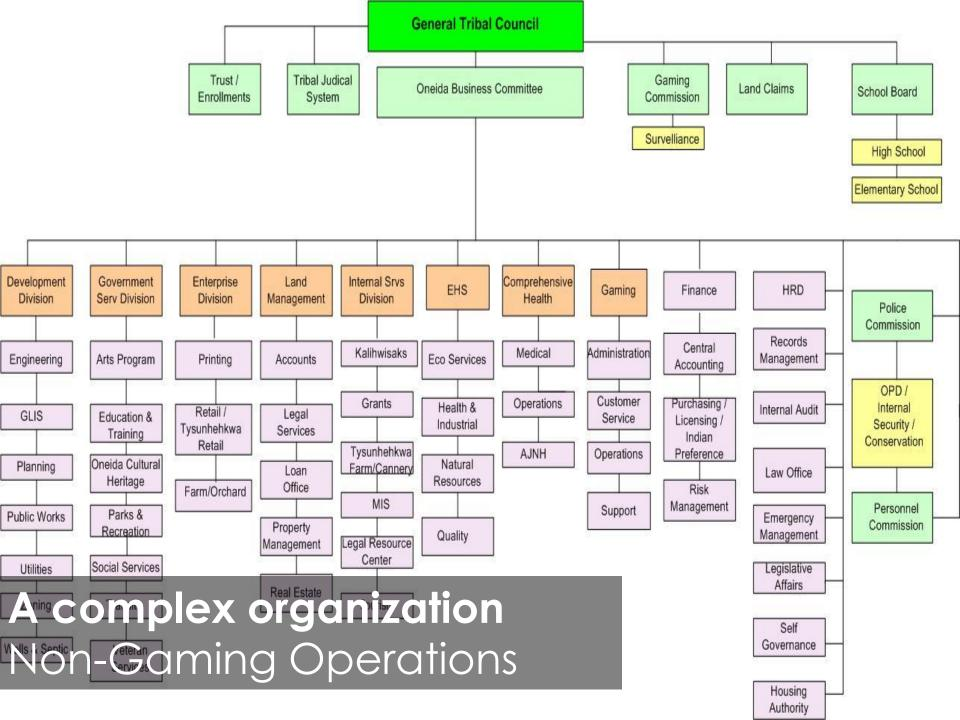
Agriculture

Forests

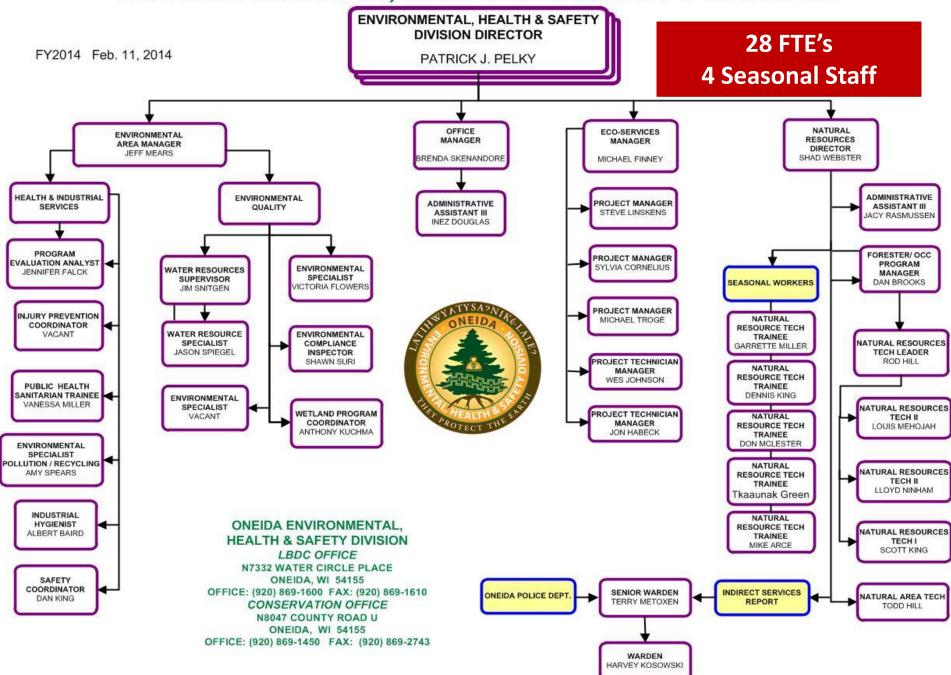
Wetlands

Commercial/Services

Transportation/Communications/ Utilities



ENVIRONMENTAL, HEALTH & SAFETY DIVISION





NRDA Resource Management Goals

Goal 1: Enhance Fishery Resources


Goal 2: Preserve & Restore Wetlands & Associated Upland Habitat

Goal 3: Improve Aquatic, Nearshore, and Riparian Habitat

Goal 4: Develop Co-Trustee Partnership Projects

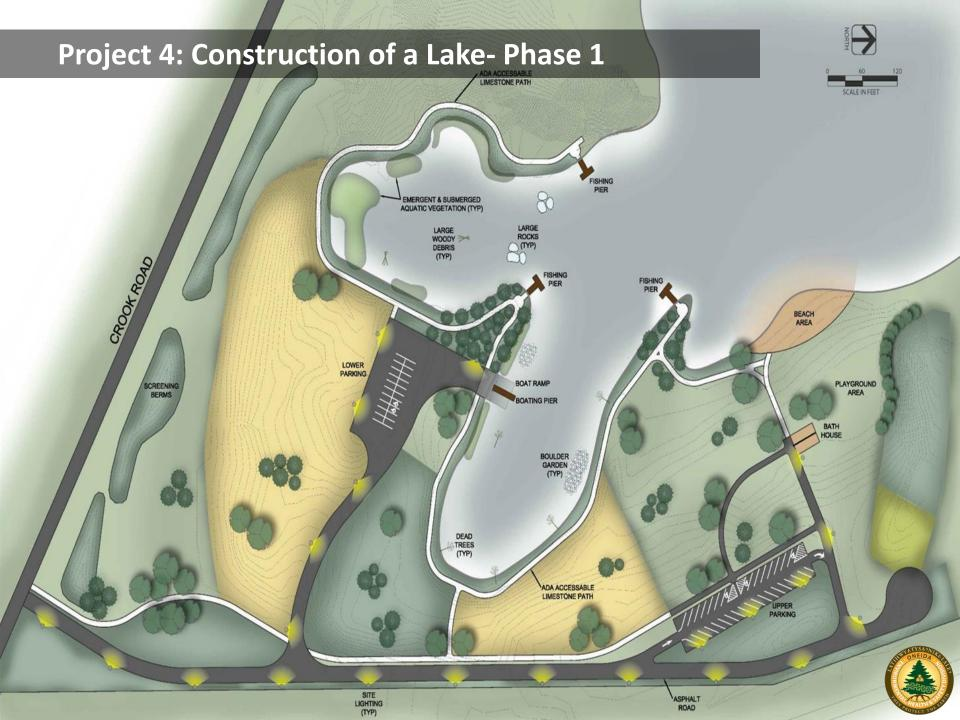




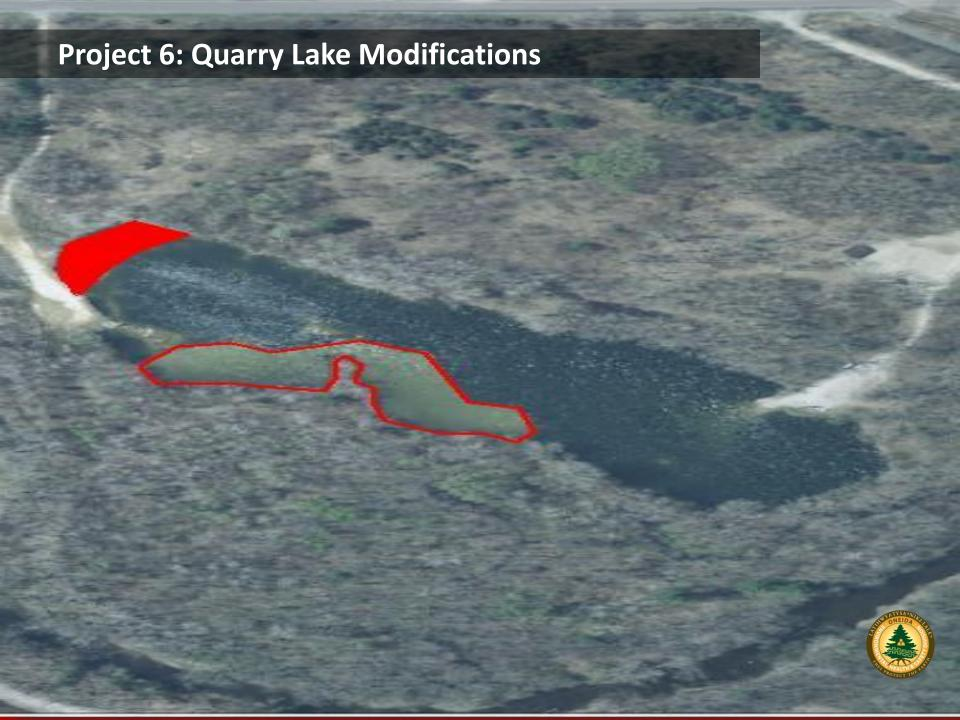
















Future Fishery Enhancement Projects

THE PARTY OF THE P

Lake Site Stocking (Initial)

- 1750 lbs of Emerald Shiner
- 1750 lbs of Fathead Minnows
- 12,000 fingerling Bluegill
- 5,000 fingerling Black Crappie
- 3,000 Large/Smallmouth bass fingerlings
- 1,200 extended growth Walleye fingerlings
- 400 extended growth Tiger Musky fingerlings

Stocking (Continuing)

- 600 extended growth Walleye fingerlings
- 20-40 extended growth Tiger Musky fingerlings
- Brook Trout
- Fathead minnows



Goal 2: Preserve & Restore Wetlands



Oneida Tribe would like to submit for land purchases matching funds in amount of \$ to protect and preserve unique lands

- We would request \$ from NRDA and we would match those \$
 with tribal and other grant funds. We would look at
 opportunities as listed below:
 - Headwaters of sub-watersheds: these would be a the greatest ecological benefits
 - Properties next to our proposed lake(s) or adjacent water bodies such as river, streams, ponds and wetlands
 - Larger tract lands with great value to watershed.





Duck Creek Headwaters projects address low-flow problems and 16-18 day of flash flooding episodes





Trustees:

- Oneida Tribe
- Menominee Nation
- Federal Agencies (F&WS for DOI & NOAA)
- State of Wisconsin
- State of Michigan (dropped out 2009)





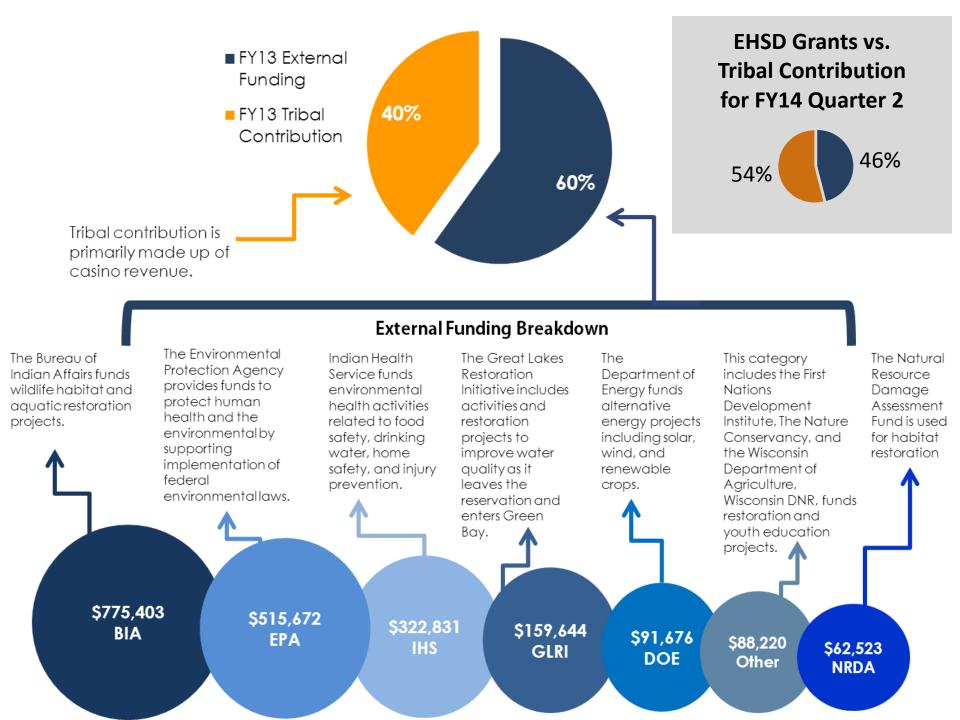












Contact Us



Daniel Brooks, Tribal Forester

Phone: 920-869-6501

Email: dbrooks@oneidanation.org

web site: www. oneidanation.org/environment

EHSD Main Office N7332 Water Circle Place PO Box 365 Oneida, WI 54155

Conservation Office PO Box 365 N8047 County Rd. U Oneida, WI 54155



Like Us on Facebook!