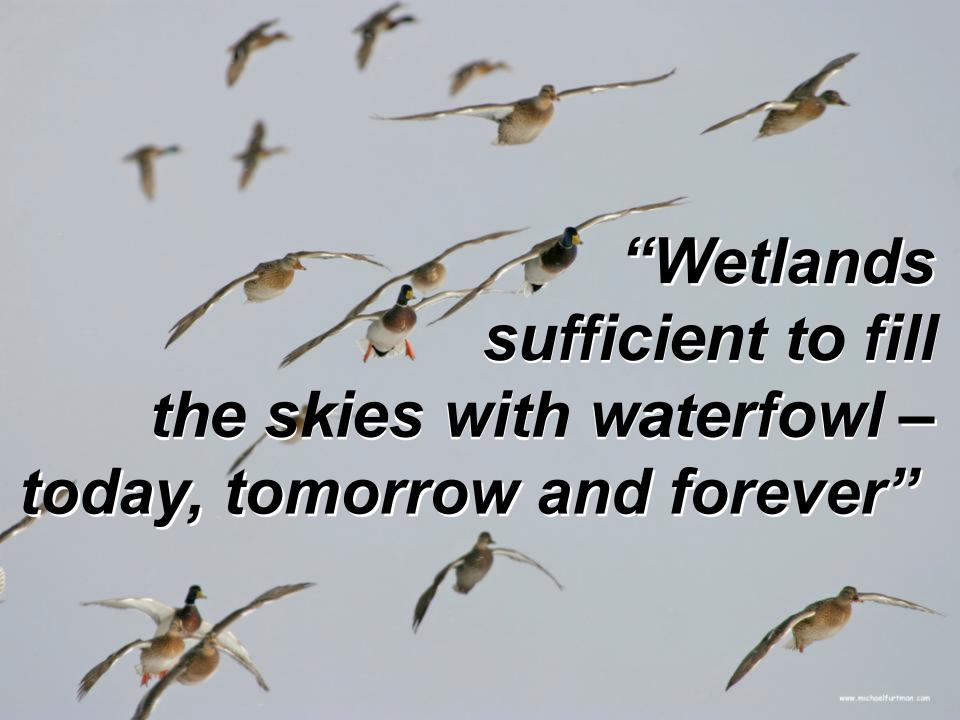
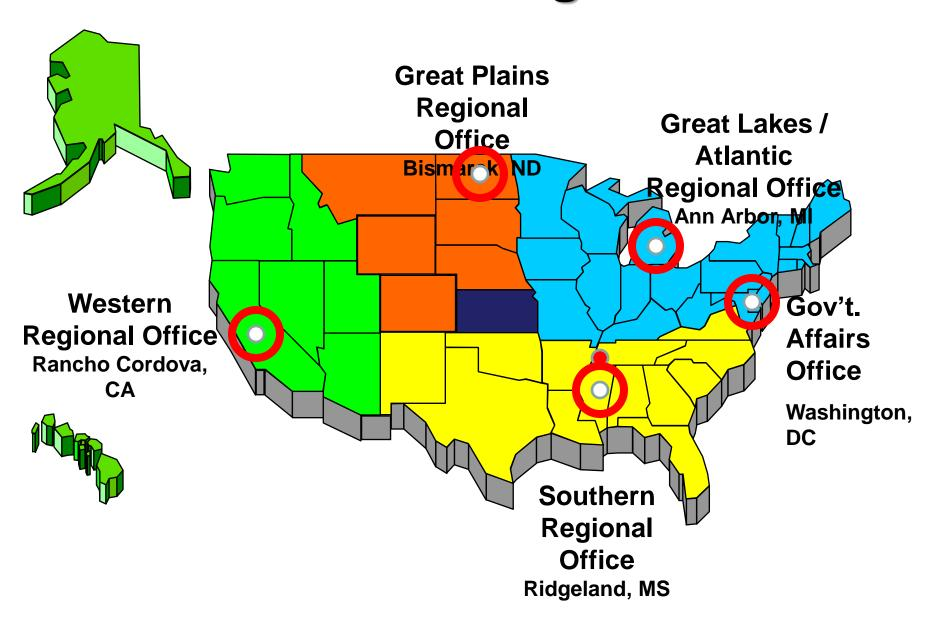
Conservation Partnering Across the Landscape

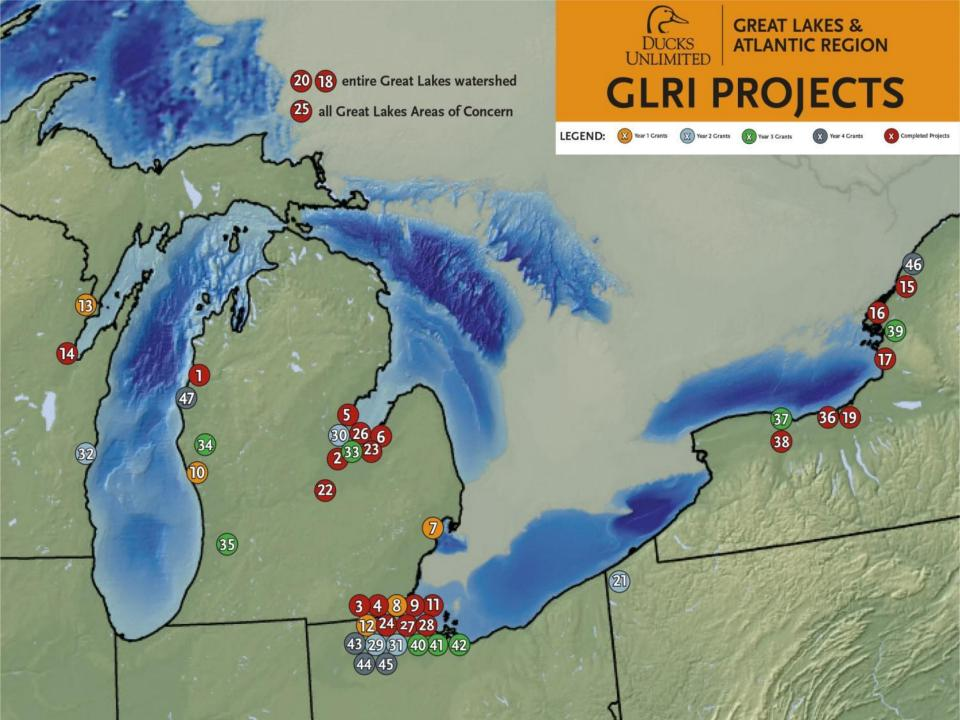




DU Conservation Regional Offices

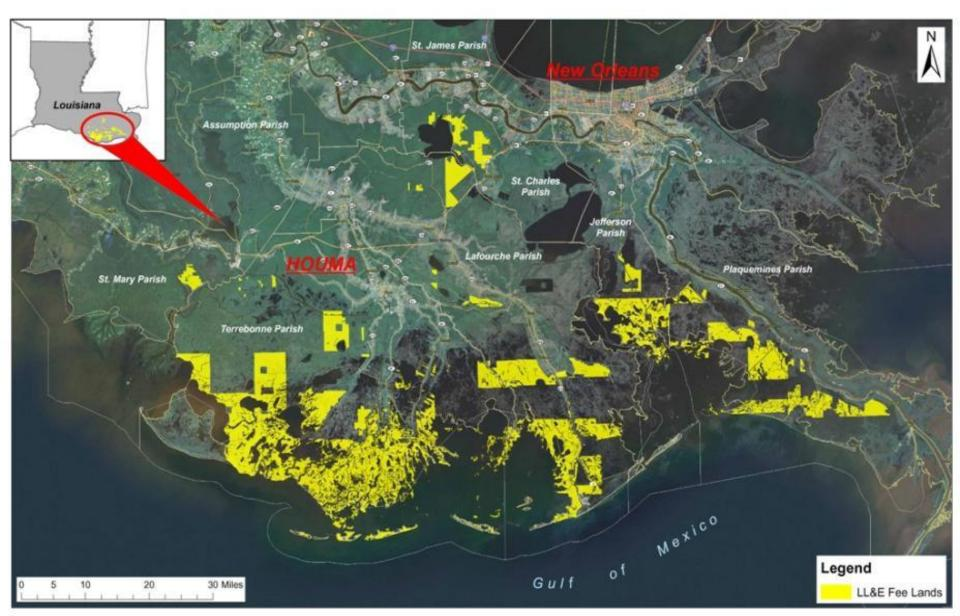








- Owns over 640K acres in coastal Louisiana



U.S. Drought Monitor California

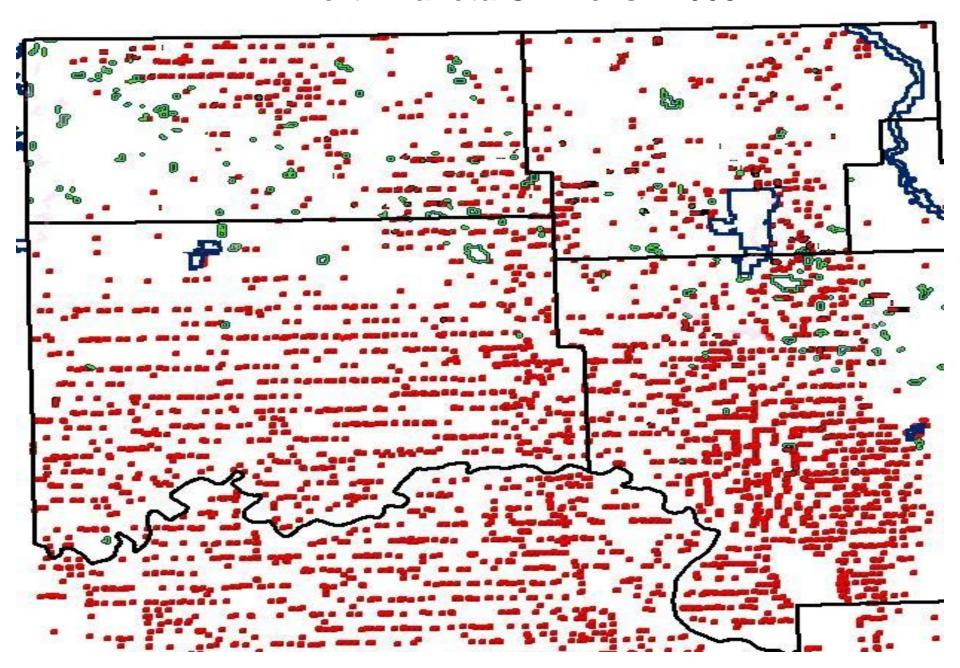
March 25, 2014

(Released Thursday, Mar. 27, 2014) Valid 8 a.m. EDT

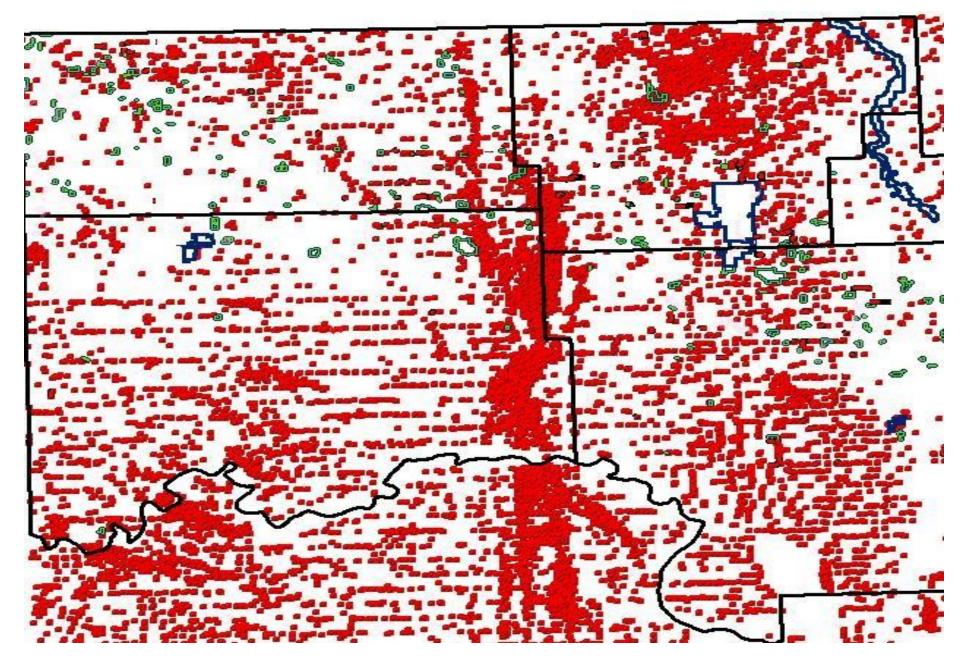
Drought Conditions (Percent Area)

		D0-D4					
Curront	0.00	1100.00	00 00	05.21	71 70	22.42	
						* 4	
	T.						
							1
	4						
				-		1	
		2		Kr.			
The state of the s	1		* 1				2007
	0						1
		1	1		1		16
		-				-	
In expand of	in	1500	-	107	N. S.		1
	and the second	No.		Towns.		at in	The state of the s
							N
VIEW W							

NW North Dakota Oil Wells - 2005



NW North Dakota Oil Wells - Present

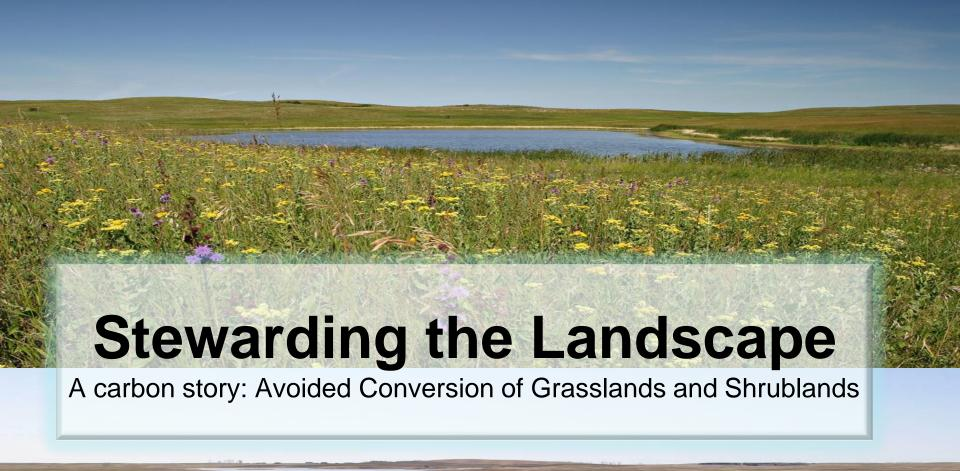




Wetland Mitigation



- In-Lieu-Fee (ND, SD, VT, NY)
- Banks (TN, ND, others)
- Permittee Responsible Mitigation









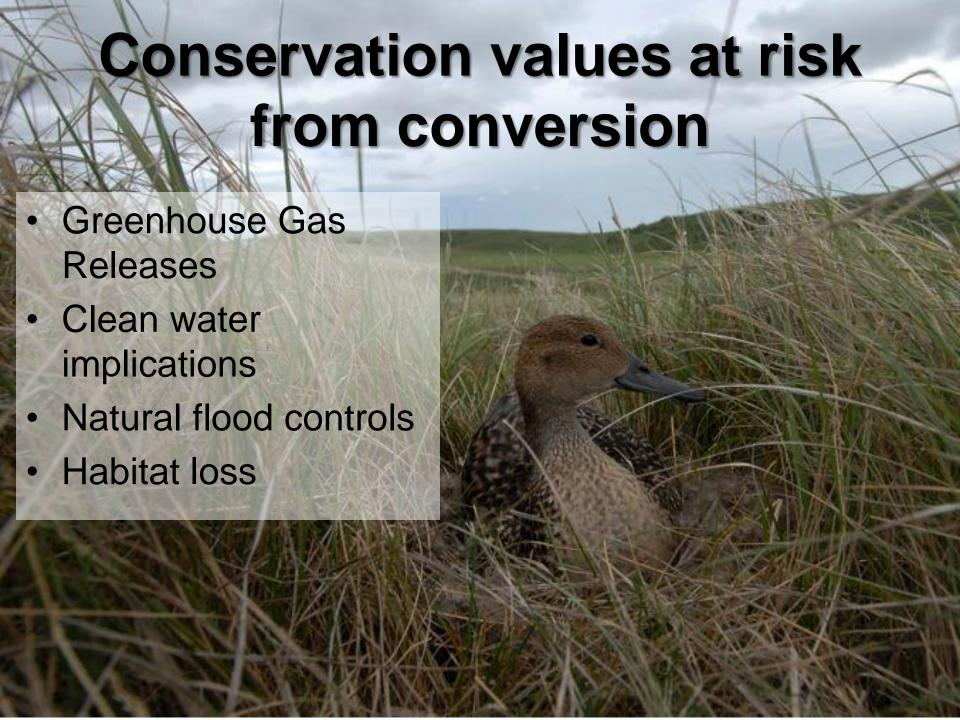
Ongoing Grassland Conversion





Grassland Conversion Hotspots





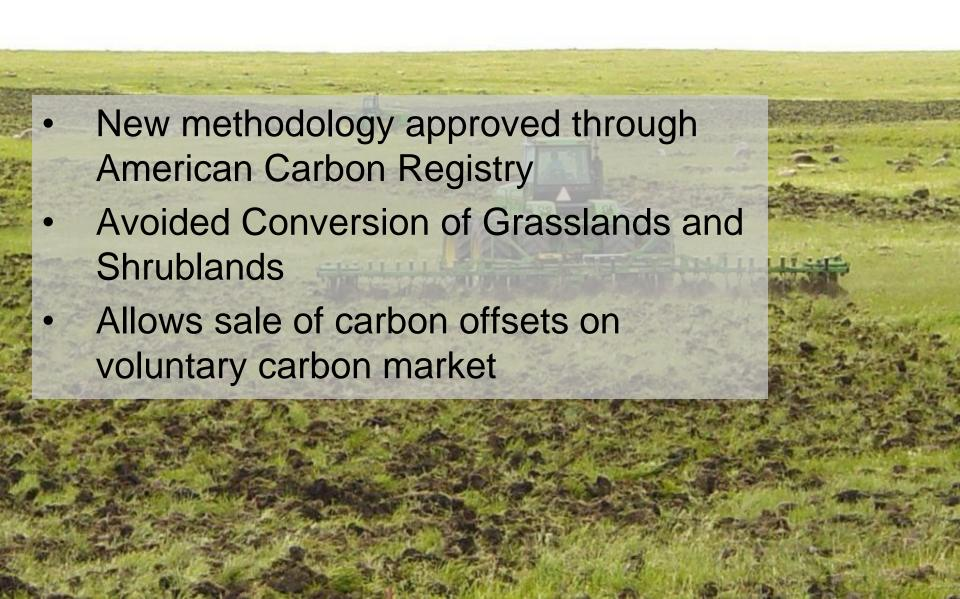
Perpetual Easements



New Funding Source



Carbon Offset Certification



Carbon Benefits

Conversion to cropland releases 40% of soil carbon in top 30 cm Prairie roots store carbon Fertilization of cropland releases N20 Grassland easements permanently avoids all these emissions

Insight into the Methodology



Benefits Beyond Carbon



