Case 7:12-cv-00087-SGW Document 4 Filed 04/25/12 Page 1 of 23 Page 1 o AT ROANOKE, VA

)

)

FILED

APR 2 5 2012

IN THE UNITED STATES DISTRICT COURT FOR THE WESTERN DISTRICT OF VIRGINIA

JULIA C. DUDLEY, CLERK BY:

UNITED STATES OF AMERICA,

Plaintiff,

v.

Civil Action No. 7:12 CV 87

BLACKSBURG COUNTRY CLUB, INC.

Defendant.

CONSENT DECREE

TABLE OF CONTENTS

I.	INTRODUCTION
II.	JURISDICTION AND VENUE
III.	PARTIES BOUND
IV.	DEFINITIONS
V.	<u>GENERAL PROVISIONS</u>
VI.	PERFORMANCE OF RESTORATION PROJECT
VII.	PAYMENTS BY THE SETTLING DEFENDANT9
VIII.	NOTICES AND SUBMISSIONS 12
IX.	INDEMNIFICATION
X.	FORCE MAJEURE
XI.	DISPUTE RESOLUTION
XII.	STIPULATED PENALTIES
XIII.	COVENANT NOT TO SUE BY THE UNITED STATES
XIV.	RESERVATION OF RIGHTS BY THE UNITED STATES
XV.	COVENANT BY THE SETTLING DEFENDANT
XVI.	EFFECT OF SETTLEMENT
XVII.	CERTIFICATION
XVIII.	ACCESS TO INFORMATION
XIX.	COMPLIANCE WITH OTHER LAWS

XX.	RETENTION OF JURISDICTION
XXI.	<u>EFFECTIVE DATE</u>
XXII.	MODIFICATION
XXIII.	LODGING AND OPPORTUNITY FOR PUBLIC COMMENT
XXIV.	<u>VOIDABILITY</u>
XXV.	TERMINATION
XXVI.	<u>SIGNATORIES/SERVICE</u>
XXVII	. <u>APPENDIX</u>
XXVII	I. <u>FINAL JUDGMENT</u>
	APPENDIX A: Restoration Plan

IN THE UNITED STATES DISTRICT COURT FOR THE WESTERN DISTRICT OF VIRGINIA

UNITED STATES OF AMERICA,

Plaintiff,

v.

Civil Action No.

BLACKSBURG COUNTRY CLUB, INC.

Defendant.

I. INTRODUCTION

A. This Consent Decree is made and entered into by and between the United States of America ("United States"), on behalf of the Secretary of the United States Department of the Interior ("DOI") acting through the U.S. Fish and Wildlife Service ("USFWS") and the Blacksburg Country Club, Inc. (the "Settling Defendant").

B. The United States has filed a complaint in this action concurrent with the lodging of this Consent Decree alleging that Settling Defendant is liable for natural resource damages under the Comprehensive Environmental Response, Compensation, and Liability Act, 42 U.S.C. §9607(a)(4)(C) ("CERCLA").

C. The Complaint against Settling Defendant seeks restoration and compensation for alleged injuries and losses to natural resources arising from the release of hazardous substances from the grounds of Settling Defendant's golf course located on Clubhouse Road in Blacksburg, Virginia, on or about July 9, 2007 (the "Release"). During this Release, hazardous substances including chlorothalonil entered into the North Fork Roanoke River (the "NF Roanoke River"). The Release resulted in injury to the aquatic ecosystem of the NF Roanoke River and the mortality of the Roanoke Logperch, an endangered species under the Endangered Species Act of 1973, 16 U.S.C. §1531, *et seq.*

D. Pursuant to the National Contingency Plan, 40 C.F.R. Part 300, and Executive Order 12580, the President has delegated authority to the Secretary of the Interior, acting through the USFWS, to act as a Federal Trustee for natural resources injured by the Release. The USFWS investigated injuries from the Release and assessed potential restoration efforts.

E. Settling Defendant has cooperated with the USFWS in the identification and development of potential restoration activities to compensate for damages alleged in the United States' complaint. Pursuant to this Consent Decree, Settling Defendant will implement the Restoration Projects described in Appendix A to this Consent Decree, which Projects have been determined by the USFWS to provide for the restoration or the replacement of equivalent natural resources that were allegedly injured, destroyed, or lost as a result of the Release. Settling Defendant is also providing monetary compensation as part of the amount identified in Section VII, Paragraph 15.

F. The Parties understand and agree that the Settling Defendant will begin implementation of the Restoration Projects after approval of the Consent Decree.

G. Settling Defendant does not admit any liability to the United States arising out of the transactions or occurrences alleged in the Complaint, nor does Settling Defendant admit any factual allegations in the Complaint or this Consent Decree.

H. The Parties recognize, and the Court by entering this Consent Decree finds, that this Consent Decree has been negotiated in good faith and implementation of this Consent Decree

will expedite the restoration of natural resources and will avoid prolonged and complicated litigation between the Parties, and that this Consent Decree is fair, reasonable, and in the public interest.

THEREFORE, it is ORDERED, ADJUDGED and DECREED as follows:

II. JURISDICTION AND VENUE

1. This Court has personal jurisdiction over the Parties and jurisdiction over the subject matter of this action pursuant to 28 U.S.C. §§ 1331, 1345, and 1362 and 42 U.S.C. §§ 9607(a) and 9613(b). Solely for the purposes of this Consent Decree, including enforcement thereof, and the underlying Complaint, the Settling Defendant waives all objections and defenses that it may have to jurisdiction of the Court or to venue in this District. The Settling Defendant shall not challenge the terms or validity of this Consent Decree or contest this Court's jurisdiction to enter or enforce this Consent Decree in this or any subsequent proceeding arising from it.

III. PARTIES BOUND

2. This Consent Decree is binding upon the United States, the Settling Defendant, and their successors and assigns. Any change in ownership or corporate or other legal status including, but not limited to, any transfer of assets or real or personal property, shall in no way alter the status or responsibilities of the Settling Defendant under this Consent Decree.

3. The undersigned representative of the Settling Defendant certifies that he or she is fully authorized to enter into the terms and conditions of this Consent Decree and to execute and bind legally the Settling Defendant to this document, and has identified on the attached signature page the name and address of an agent who is authorized to accept service of process by mail on behalf of that party with respect to all matters arising under or relating to this Consent Decree.

The Settling Defendant shall notify the U.S. Department of Justice and DOI in accordance with Section VIII below of any change in the identity or address of the Settling Defendant, its agent for service, or its counsel.

4. Settling Defendant shall provide a copy of this Consent Decree to each contractor hired to perform the Restoration Projects required by this Consent Decree and shall condition all contracts entered into hereunder upon performance of the Restoration Projects in conformity with the terms of the Consent Decree. Settling Defendant or its contractor shall provide written notice of the Consent Decree to all subcontractors hired to perform any portion of the Restoration Projects required by the Consent Decree. Settling Defendant shall nonetheless be responsible for ensuring that its contractors and subcontractors perform the Restoration Projects contemplated herein in accordance with this Consent Decree.

IV. <u>DEFINITIONS</u>

5. Unless otherwise defined herein, terms used in this Consent Decree which are defined in CERCLA or in regulations promulgated thereunder shall have the meaning assigned to them in that statute or regulation. Whenever terms listed below are used in this Consent Decree or in the appendix attached hereto and incorporated hereunder, the following definitions shall apply:

"CERCLA" shall mean the Comprehensive Environmental Response, Compensation, and Liability Act, 42 U.S.C. §§9601-9675.

"Certificate of Completion" shall mean the written statement which USFWS shall provide to Settling Defendant recognizing its completion of the Restoration Projects

"Complaint" shall mean the civil complaint filed in this action by the United States concurrently with the lodging of this Consent Decree. "Consent Decree" shall mean this Consent Decree and all appendices attached hereto. All appendices are incorporated herein by reference. In the event of a conflict between this Decree and any appendix, this Decree shall control.

"Costs" shall mean, for the purposes of this Consent Decree, the costs incurred by the United States in assessing the natural resources actually or potentially injured, destroyed, or lost as a result of the alleged Release, and oversight costs related to the implementation of the Restoration Projects to be incurred by USFWS. However, "Costs" shall not include "USFWS Travel Costs."

"Date of Lodging" shall mean the date that this Consent Decree is lodged with the Clerk of Court.

"Day" shall mean a calendar day unless expressly stated to be a working day. In computing any period of time under this Consent Decree, where the last day would fall on a Saturday, Sunday or Federal holiday, the period shall run until the close of business of the next working day.

"DOI" shall mean the United States Department of the Interior and any successor departments or agencies of the United States.

"Effective Date" shall mean the the date upon which this Consent Decree is entered by the Court as provided in Section XXI of this Consent Decree (Effective Date).

"Interest" shall mean interest at the rate specified for interest on investments of the EPA Hazardous Substance Superfund established by 26 U.S.C. § 9507, compounded annually on October 1 of each year, in accordance with 42 U.S.C. § 9607(a). The applicable rate of interest shall be the rate in effect at the time the interest accrues. The rate of interest is subject to change

on October 1 of each year.

"Natural Resources" shall mean land, resident and anadromous fish, wildlife, biota, air, surface water (including sediments), wetlands, ground water, drinking water supplies, and all other such resources belonging to, managed by, held in trust by, appertaining to, or otherwise controlled by the United States.

"Natural Resource Damages" shall mean for the purposes of this Consent Decree, any damages recoverable by the United States under CERCLA for injury to, destruction of, loss of, or loss of use of Natural Resources as a result of the Release, including the reasonable costs of assessing the damage.

"Natural Resource Trustee" or "Trustee" shall mean DOI.

"NRDAR Fund" means the DOI Natural Resource Damage Assessment and Restoration Fund, established pursuant to 43 U.S.C. " 1474b and 1474b-1.

"Paragraph" shall mean a portion of this Consent Decree identified by an Arabic numeral or an upper case letter.

"Parties" shall mean the United States and the Settling Defendant.

"Plaintiff" shall mean the United States.

"Release" shall mean the alleged release of hazardous substances from Settling Defendant's golf course on or about July 9, 2007, as described more fully in the United States' Complaint in this matter.

"Restoration Projects" shall mean those restoration actions described and scheduled in Appendix A to this Consent Decree.

"Section" shall mean a portion of this Consent Decree identified by a Roman numeral. "Settling Defendant" shall mean Blacksburg Country Club Inc.

⁶

"United States" shall mean the United States of America, including its departments, agencies and instrumentalities.

"USFWS" shall mean the Fish and Wildlife Service of the United States Department of the Interior, and any successor departments or agencies of the United States.

"USFWS Travel Costs" shall mean lodging, transportation, per diem and incidental travel costs incurred by USFWS personnel based in offices other than USFWS offices in Virginia and Washington, DC for travel to the NF Roanoke River for the purpose of reviewing Settling Defendant's design and implementation of the Restoration Projects, especially Project 1 set forth in Appendix A.

V. GENERAL PROVISIONS

6. <u>Objectives of the Parties</u>. This Consent Decree provides the terms upon which the Parties agree to settle all claims of the Natural Resource Trustee against the Settling Defendant, under applicable federal law, for Natural Resource Damages resulting from the Release, as alleged in the Complaint.

7. <u>Obligations of the Settling Defendant</u>. In settlement of the claims of the Natural Resource Trustee, the Settling Defendant will perform those actions provided in Sections VI and VII below.

8. <u>Compliance with Applicable Law</u>. All activities undertaken by the Settling Defendant pursuant to this Consent Decree shall be performed in accordance with the requirements of all applicable federal and state laws and regulations.

VI. PERFORMANCE OF RESTORATION PROJECT

9. The Settling Defendant shall finance and perform the Restoration Projects in accordance

with this Consent Decree and the Restoration Plan. The Restoration Plan is attached hereto and incorporated herein by reference as Appendix A. The Restoration Plan including any amendments thereto, shall be fully enforceable under this Consent Decree.

10. Where implementation of any portion of the Restoration Project requires a federal, State or local permit, certification or approval, Settling Defendant shall ensure timely and complete applications are submitted and will take all other steps necessary to obtain such permit, certification or approval, where required. This Consent Decree is not and shall not be construed to be a permit issued pursuant to any federal or State statute or regulation, nor shall it be construed in any way to affect any past, current or future obligation of Settling Defendant or any other person or entity to comply with any federal, State or local law.

11. Within 45 days of completion of the Restoration Projects, Settling Defendant shall prepare and submit to the USFWS a report describing the work performed and any problems encountered in performing the work. This report will be subject to the review and approval of the USFWS.

12. If the USFWS determines that modification to the Restoration Projects as implemented is necessary to carry out and maintain the restoration set forth in Appendix A, the USFWS may require that the Settling Defendant implement such modification provided, however, that a modification may only be required pursuant to this Paragraph to the extent that it is consistent with the scope of the restoration set forth in Appendix A. If Settling Defendant objects to any modification determined by USFWS to be necessary pursuant to this Paragraph, it may seek dispute resolution pursuant to Section XI (Dispute Resolution). Appendix A shall be modified in accordance with final resolution of the dispute. Settling Defendant shall implement any work

required by any modifications incorporated into Appendix A in accordance with this Paragraph. If Settling Defendant requests an extension of time due to such modification, it shall be granted at the discretion of the USFWS, in accordance with Section XXII (Modification), and an extension by the USFWS shall not be unreasonably withheld.

13. Upon the USFWS determination, following the monitoring period required by Appendix A, that the Restoration Projects have been implemented as required in Appendix A, the USFWS shall provide Settling Defendant with a Certificate of Completion.

14. Notwithstanding any action by the United States, including, without limitation, its review and approval of any design, plan, report, or other information or action formulated by Settling Defendant under this Consent Decree, Settling Defendant is and shall remain solely responsible for compliance with all terms and requirements of this Consent Decree, including those related to success criteria.

VII. PAYMENTS BY THE SETTLING DEFENDANT

15. a. <u>Payment of Costs</u> - Settling Defendant shall pay the United States \$18,964.34 in reimbursement of the United States' natural resource damage assessment costs and for the cost of the USFWS oversight of the Restoration Projects. Payment shall be made in two installments. Each installment, except for the first, on which no interest shall be due, shall include the principal amount due plus an additional sum for accrued Interest on the declining principal balance calculated from the Effective Date of this Consent Decree. The first payment of \$9,482.17 shall be due within 30 days of the Effective Date of this Consent Decree. The second payment of \$9,482.17, plus accrued Interest, shall be due within 395 days of the Effective Date of this Consent Decree. Settling Defendant may accelerate these payments, and Interest due on

the accelerated payments shall be reduced accordingly.

b. Payment shall be made by Electronic Funds Transfer ("EFT") to the U.S.

Department of Justice account in accordance with current EFT procedures, referencing "BCC-North Fork Roanoke River Fish Kill," Account Number NRDA 14X5198, USAO File Number 2011V00271, and DOJ case number 90-11-3-09770. Payment shall be made in accordance with instructions to be provided by the Financial Litigation Unit of the United States Attorney's Office for the Western District of Virginia following lodging fo the Consent Decree. Any EFTs received at the U.S. DOJ lockbox bank after 11:00 am (Eastern Time) will be credited on the next business day. On the day that the transfer is made, Settling Defendant shall send evidence of the transfer along with correspondence referencing this Consent Decree and the DOJ Case Number 90-11-3-09770 and the civil action case name and number to:

> U.S. Department of the Interior Natural Resource Damage Assessment and Restoration Program Attn: Restoration Fund Manager 1849 C Street, NW Mailstop 3548 Washington, DC 20240

and to:

Chief, Environmental Enforcement Section Environment and Natural Resources Division Re: DJ #90-11-3-09770 U.S. Department of Justice P.O. Box 7611 Washington, DC 20044

and to:

Field Supervisor United States Fish & Wildlife Service Virginia Field Office 6669 Short Lane Gloucester, VA 23061 and to:

Kimberly Gilmore U.S. Department of the Interior Office of the Solicitor Three Parkway Center, Room 385 Pittsburgh, PA 15220

In the event that any payment required by this Paragraph 15.a is not made by the specified date, Settling Defendant shall pay interest on the unpaid balance. Interest shall begin to accrue commencing on the 31st day after the Effective Date and continue to accrue through the date of payment in accordance with the statutory judgment interest rate provided for in 28 U.S.C. §1961. All accrued interest shall be paid at the time the principal amount of costs is paid.

c. <u>Payment of USFWS Travel Costs</u> - Settling Defendant shall pay all USFWS Travel Costs. On a periodic basis, USFWS will send Settling Defendant a bill requiring payment that includes a summary of USFWS Travel Costs. Settling Defendant shall make all payments within forty-five (45) days of Settling Defendant's receipt of each bill requiring payment. Settling Defendant shall make all payments required by this Paragraph 15.c by using the U.S. Treasury's Automated Clearing House (ACH)/Remittance Express, or in the event said program is not available to Settling Defendant then via Federal Wire Transfer. Payment shall be made in accordance with instructions provided by the U.S. Department of the Interior referencing Settling Defendant's name and address, "BCC-North Fork Roanoke River Fish Kill," Account Number NRDA 14X5198 and DOJ Case No. 90-7-1-10446. Any EFTs received after 11:00 am (Eastern Time) will be credited on the next business day. If those EFT programs are not available, then a certified or cashier's check or checks made payable to "Department of the Interior," and referencing Settling Defendant's name and address, "BCC-North Fork Roanoke River Fish Kill," Account Number "NRDA 14X5198" and DOJ Case No. 90-7-1-10446.

Settling Defendant shall send the check(s) to:

DOI Restoration Fund NBC Division of Financial Management Services Branch of Accounting Operations Attn: Collection Officer Mail Stop D-2770 7401 West Mansfield Ave. Lakewood, CO 80245

Settling Defendant shall send notice of EFT or check payments to the United States as specified in Section VIII (Notices and Submissions).

VIII. NOTICES AND SUBMISSIONS

16. Whenever, under the terms of this Consent Decree, written notice is required to be given or a report or any other document is required to be sent by one Party to another, it shall be directed to individuals at the addresses specified below, unless it is otherwise specifically provided in this Consent Decree. Any communication to be directed to the USFWS shall be directed to each of the representatives of the United States identified below. Any change in the designated by any Party must be made in writing to the other Party. All notices shall be sent by first-class mail. All notices and submissions shall be considered effective upon receipt, unless otherwise provided.

As to the United States:

U.S. Department of Justice:

Chief, Environmental Enforcement Section Environment and Natural Resources Division Re: DJ # 90-11-3-09770 U.S. Department of Justice P.O. Box 7611 Washington, DC 20044-7611 U.S. Department of the Interior:

Regional Director Northeast Regional Director U.S. Fish and Wildlife Service 300 Westgate Center Drive Hadley, MA 01035-9587

and

Kimberly Gilmore U.S. Department of the Interior Office of the Solicitor Three Parkway Center, Room 385 Pittsburgh, PA 15220

As to Settling Defendant:

Tom Duetsch General Manager Blacksburg Country Club, Inc. 1064 Clubhouse Road Blacksburg, VA 24060

IX. INDEMNIFICATION

17. The United States does not assume any liability by entering into this Consent Decree or by virtue of any activities to be performed by the Settling Defendant under this Consent Decree. The Settling Defendant shall indemnify, save, and hold harmless the United States and its officials, agents, employees, contractors, subcontractors or representatives for or from any and all claims or causes of actions arising from, or on account of, negligent or other wrongful acts or omissions of the Settling Defendant, its officers, directors, employees, agents, contractors, subcontractors, and any persons acting on its behalf or under its control, in carrying out activities pursuant to this Consent Decree. Further, the Settling Defendant agrees to pay the United States all costs it incurred including, but not limited to, attorneys fees and other expenses of litigation and settlement arising from, or on account of, claims made against the United States based on negligent or other wrongful acts or omissions of the Settling Defendant, its officers, directors, employees, agents, subcontractors, and any persons acting on its behalf or under its control, in carrying out activities pursuant to this Consent Decree. The United States shall not be held out as a party to any contract entered into by or on behalf of the Settling Defendant in carrying out activities pursuant to this Consent Decree. Neither the Settling Defendant nor any contractor hired by them shall be considered an agent of the United States.

18. The United States shall give the Settling Defendant notice of any claim for which the United States plans to seek indemnification pursuant to this Section and shall consult with the Settling Defendant prior to settling such claim.

19. The Settling Defendant waives all claims against the United States for damages or reimbursement or for set-off of any payments made or to be made to the United States arising from or on account of any contract, agreement or arrangement between the Settling Defendant and any person for performance of the Restoration Projects including, but not limited to, claims on account of construction delays. In addition, the Settling Defendant shall indemnify and hold harmless the United States with respect to any and all claims for damages or reimbursement arising from or on account of any contract, agreement or arrangement between the Settling Defendant and any person for performance of the Restoration Projects, including but not limited to, claims on account of any contract, agreement or arrangement between the Settling Defendant and any person for performance of the Restoration Projects, including but not limited to, claims on account of construction delays.

X. FORCE MAJEURE

20. *"Force Majeure,"* for purposes of this Consent Decree, is defined as any event arising from causes beyond the control of the Settling Defendant or any entity controlled by the Settling

Defendant, including but not limited to its contractors, that delays or prevents the performance of any obligation under this Consent Decree despite the Settling Defendant's best efforts to fulfill the obligation, except the obligations to make payments described in Section VII of this Consent Decree shall not be subject to force majeure. The requirement that Settling Defendant exercise "best efforts to fulfill an obligation" includes using best efforts to anticipate any potential *force majeure* (1) as it is occurring and (2) following the potential event and best efforts to address and mitigate the effects of any potential *force majeure* event (1) as it is occurring and (2) following the potential to the greatest extent possible. "*Force Majeure*" does not include financial inability to conduct any obligations under this Consent Decree.

21. If any circumstance occurs or has occurred that may delay the performance of any obligation under this Consent Decree, whether or not caused by *force majeure*, the Settling Defendant shall orally notify the United States within 48 hours of the time that Settling Defendant first knew or should have known that the event might cause a delay. Within 5 days thereafter, the Settling Defendant shall provide in writing to the United States a detailed description of the reasons for the delay; the anticipated duration of the delay; all actions taken or to be taken to prevent or minimize the delay; a schedule for implementation of any measures to be taken to prevent or mitigate the delay or the effect of the delay; Settling Defendant's rationale for attributing such delay to a *force majeure* if it intends to assert such a claim; and a statement as to whether, in the opinion of the Settling Defendant, such event may cause or contribute to an endangerment to public health or the environment. The Settling Defendant shall include with any notice all available documentation supporting its claim that the delay was attributable to a

force majeure. Failure to comply with the above requirements shall preclude the Settling Defendant from asserting any claim of *force majeure* for that circumstance for the period of time of such failure to comply, and for any additional delay caused by such failure. Settling Defendant shall be deemed to know of any circumstance of Settling Defendant, any entity controlled by Settling Defendant, or Settling Defendant's contractor knew or should have known.

22. If the United States agrees that the delay or anticipated delay is attributable to a *force majeure*, the time for performance of the obligations under this Consent Decree that are affected by the *force majeure* will be extended by the United States for such time as is necessary to complete those obligations. An extension of the time for performance of the obligations affected by the *force majeure* shall not, of itself, extend the time for performance of any other obligation. If the United States does not agree that the delay or anticipated delay has been or will be caused by a *force majeure*, the United States will notify Settling Defendant in writing of its decision. If the United States agrees that the delay is attributable to a *force majeure*, the United States will notify the Settling Defendant in writing of the length of the extension, if any, for performance of the obligations affected by the *force majeure*.

23. If the Settling Defendant elects to invoke the dispute resolution procedures set forth in Section XI (Dispute Resolution), it shall do so no later than 15 days after receipt of the United States' notice. In any such proceeding, the Settling Defendant shall have the burden of demonstrating by a preponderance of the evidence that the delay or anticipated delay has been or will be caused by *force majeure*, that the duration of the delay or the extension sought was or will be warranted under the circumstances, that best efforts were exercised to avoid and mitigate the effects of the delay, and that the Settling Defendant complied with the requirements of

Paragraphs 20 and 21, above. If the Settling Defendant carries this burden, the delay at issue shall be deemed not to be a violation by the Settling Defendant of the affected obligations of this Consent Decree as identified by the United States and the Court.

XI. <u>DISPUTE RESOLUTION</u>

24. Unless otherwise expressly provided for in this Consent Decree, the dispute resolution procedure of this Section shall be the exclusive mechanism to resolve disputes arising under or with respect to this Consent Decree and its Appendix. However, such procedures shall not apply to actions by the Plaintiff to enforce obligations of the Settling Defendant that have not been disputed in accordance with this Section.

25. Any dispute subject to dispute resolution under this Consent Decree shall be the subject of informal negotiations between the Plaintiff and Settling Defendant. The dispute shall be considered to have arisen when Settling Defendant sends Plaintiff a written notice of dispute. The period of informal negotiations shall not exceed twenty-one (21) days from the date the dispute arises, unless that period is modified by written agreement. If informal negotiations are unsuccessful, then Plaintiff's position shall control unless Settling Defendant files with the Court a petition to resolve the dispute within thirty (30) days after the conclusion of the informal negotiation period. In any dispute under this Paragraph, Settling Defendant shall bear the burden of demonstrating that its position complies with this Consent Decree and with the applicable provisions of CERCLA, and that Settling Defendant is entitled to relief under applicable law. The United States may argue that its position is reviewable only on the record and must be upheld unless arbitrary and capricious or otherwise not in accordance with law.

26. The invocation of dispute resolution procedures under this Section shall not extend,

postpone or affect in any way any obligations of the Settling Defendant under this Consent Decree not directly in dispute. Stipulated Penalties with respect to the disputed matter shall continue to accrue from the first day of noncompliance, but payment shall be stayed pending resolution of the dispute as provided in Paragraph 31, below. If Defendant does not prevail on the dispute issue, Stipulated Penalties shall be assessed and paid as provided in Section XII (Stipulated Penalties).

XII. <u>STIPULATED PENALTIES</u>

27. Settling Defendant shall be liable for Stipulated Penalties to the United States for \$500 per violation of this Consent Decree per day as specified below, unless excused under Section X (*Force Majeure*) or, with respect to the obligations specified in Section VI (Performance of Restoration Project), occurring as a result of a failure by Settling Defendant to timely obtain the necessary permits, certifications or approvals despite the best efforts of Settling Defendant to obtain such permits, certifications or approvals. A violation includes failing to perform any obligation required by the terms of this Consent Decree (including Appendix A), according to all applicable requirements of this Consent Decree (including Appendix A), and within the specified time schedules established by or approved under this Decree (including Appendix A).

28. All penalties shall begin to accrue on the day after Settling Defendant should have performed an obligation specified in the previous Paragraph and shall continue to accrue through the day Settling Defendant complies with the obligation. Stipulated Penalties shall accrue simultaneously for separate violations of this Consent Decree.

29. All penalties due under this Section shall be due and payable within thirty (30) days of Settling Defendant's receipt of a demand for payment from the United States, unless Settling

Defendant invokes dispute resolution under Section XI of this Consent Decree. If Settling Defendant invokes dispute resolution under Section XI, then stipulated penalties shall be due as specified in Paragraph 31.

30. All payments to the United States under this Section shall be paid by certified check made payable to "U.S. Treasury." The payment shall be mailed to the U.S. Attorney's Office, Western District of Virginia, Roanoke, Virginia 24011-2305, referencing "U.S. v. Blacksburg Country Club, Inc.," USAO File Number 2011V00271; DOJ Case No. 90-11-3-09770, and the name and address of the party making payment. Copies of the check and notice shall be sent to the United States as specified in Section VIII (Notices).

31. Stipulated Penalties shall continue to accrue as provided in Paragraph 26, above, during any Dispute Resolution, with interest on accrued penalties payable and calculated at the rate established by the Secretary of the Treasury, pursuant to 28 U.S.C. §1961, but need not be paid until the following:

a. If the dispute is resolved by agreement, Settling Defendant shall pay accrued penalties determined to be owing, together with interest, to the United States within thirty (30) days of the effective date of that agreement;

b. If the dispute is submitted to the Court and Plaintiff prevails in whole or in part, Settling Defendant shall pay all accrued penalties determined by the Court to be owing, together with interest, within sixty (60) days of receiving the Court's decision or order, except as provided in Subparagraph c., below;

c. If any Party appeals the District Court's decision, Settling Defendant shall pay all accrued penalties determined to be owing, together with interest, within fifteen (15) days of

receiving the final appellate court decision.

32. In the event Settling Defendant fails to pay stipulated penalties when due, the United States may institute a legal proceeding to collect such penalties, as well as interest accruing on any unpaid balance, as provided by law.

33. The United States may, in the unreviewable exercise of its discretion, reduce or waive Stipulated Penalties otherwise due under this Consent Decree.

34. Nothing in this Consent Decree shall be construed as prohibiting, altering, or in any way limiting the ability of the United States to seek any other remedies or sanctions available by virtue of Settling Defendant's violation of this Consent Decree.

XIII. COVENANT NOT TO SUE BY THE UNITED STATES

35. In consideration of the satisfactory performance by Settling Defendant of all of its obligations under this Consent Decree, and except as provided in Paragraphs 36 (General Reservation of Rights) and Paragraph 37 (Special Reservation of Rights for Unknown Conditions and New Information), the United States hereby covenants not to sue or take administrative action against the Settling Defendant for Costs or Natural Resource Damages. These covenants not to sue shall take effect upon the issuance of the Certificate of Completion by the United States pursuant to Paragraph 13 and the receipt by the United States of all payments due pursuant to Section VII (Payments by Settling Defendant) and Section XII (Stipulated Penalties), whichever occurs last. These covenants not to sue are conditioned upon the complete and satisfactory performance by the Settling Defendant of its obligations under this Consent Decree. These covenants not to sue extend only to the Settling Defendant and do not extend to any other person.

XIV. <u>RESERVATION OF RIGHTS</u>

36. <u>General Reservation of Rights</u>. Nothing in the Consent Decree is intended to be, nor shall be construed as, a release from liability or a covenant not to sue for any claim or cause of action, administrative or judicial for the following:

- a. Settling Defendant's failure to pay the United States' Costs, complete the Restoration Projects, or comply with any other obligation or requirement of this Consent Decree;
- b. Claims brought on behalf of the United States, including Federal agencies, for costs, damages, and expenses of any sort, other than for Costs and Natural Resources Damages that are the subject of this Consent Decree;
- Past, present, or future releases, discharges, or spills of hazardous substances
 other than the Release described in this Consent Decree;
- d. Liability for violations of Federal law which occur during or incident to the implementation of the Restoration Projects; and
- e. Any and all criminal liability.

37. Special Reservation of Rights for Unknown Conditions and New Information.

Notwithstanding any other provision of this Consent Decree, the United States reserves the right to institute proceedings against the Settling Defendant in this action or in a new action seeking recovery of Natural Resource Damages, including costs of damages assessment, resulting from the Release based on: (1) conditions unknown to the United States as of the date of lodging of this Consent Decree, that contributes to injury to, destruction of, or loss of Natural Resources; or (2) new information received by the Trustee after the date of lodging of the Consent Decree which indicates that there is injury to, destruction of, or loss of Natural Resources of a type or future persistence that was unknown to the United States as of the date of execution of this Consent Decree.

38. The failure of the United States to insist upon strict and prompt performance of any provision of this Consent Decree shall not operate as a waiver of any requirement of this Consent Decree or of the United States' right to insist on prompt compliance in the future with such provision, and shall not prevent a subsequent action by the United States to enforce such a provision.

39. Notwithstanding any other provision of this Consent Decree, the United States retains all authority and reserves all rights to take any and all responses actions authorized by law.

XV. <u>COVENANT BY THE SETTLING DEFENDANT</u>

40. Settling Defendant hereby covenants not to sue and agrees not to assert any claims or causes of action against the United States or its employees, representatives or contractors, with respect to the Release, this Consent Decree, any payments made under this Consent Decree, the Restoration Projects, or the United States' oversight or approval of the Restoration Projects, including, but not limited to, any claims under the United States Constitution, the Tucker Act, 28 U.S.C. § 1491, the Equal Access to Justice Act, 28 U.S.C. § 2412, as amended, Sections 111, 112, or 113 of CERCLA, 42 U.S.C. § 9611, 9612, and 9613, or at common law.

41. Settling Defendant hereby covenants not to oppose entry of this Consent Decree by this Court or to challenge any provision of this Consent Decree unless the United States notifies it in writing that it no longer supports entry of the Consent Decree.

Case 7:12-cv-00087-SGW Document 4 Filed 04/25/12 Page 26 of 33 Pageid#: 115

XVI. EFFECT OF SETTLEMENT

42. Nothing in this Consent Decree shall be construed to create any rights in, or grant any cause of action to, any person not a Party to this Consent Decree. The preceding sentence shall not be construed to waive or nullify any rights that any person not a signatory to this Consent Decree may have under applicable law. Each of the Parties expressly reserves any and all rights, defenses, claims, demands, and causes of action which each Party may have with respect to any matter, transaction, or occurrence relating in any way to Natural Resources Damages or Costs against any person not a Party hereto.

43. Contribution Protection. The Parties agree, and by entering this Consent Decree this Court finds, that Settling Defendant is entitled, as of the effective date of this Consent Decree, to protection from contribution actions or claims as provided by Section 113(f)(2) of CERCLA, 42 U.S.C. §9613(f)(2), or other applicable law, for "matters addressed" in this Consent Decree. The "matters addressed" in this Consent Decree are Natural Resource Damages and Costs.

44. In any subsequent administrative or judicial proceeding initiated by the United States for injunctive relief, recovery of response costs, or other appropriate relief relating to the Site, Settling Defendant shall not assert, and may not maintain, any defense or claim based upon the principles of waiver, res judicata, collateral estoppel, issue preclusion, claim-splitting, or other defenses based upon any contention that the claims raised by the United States in the subsequent proceeding were or should have been brought in the instant case; provided, however, that nothing in this Paragraph affects the enforceability of the covenants not to sue set forth in Section XIII Paragraph 36 (Covenant Not To Sue by the United States).

Case 7:12-cv-00087-SGW Document 4 Filed 04/25/12 Page 27 of 33 Pageid#: 116

XVII. CERTIFICATION

45. Settling Defendant certifies that, to the best of its knowledge and belief, it has fully and accurately disclosed to the United States all information requested by the United States that is currently in the possession of Settling Defendant or its officers, employees, contractors, or agents.

XVIII. ACCESS TO INFORMATION

46. Settling Defendant shall provide to the United States, upon request, copies of all documents and information within its possession or control or that of its contractors or agents relating to the Release or to the implementation of this Consent Decree. Settling Defendant shall also make available to the United States, for purposes of investigation, information gathering, or testimony, its employees, agents, or representatives with knowledge of relevant facts concerning the implementation of the Restoration Projects.

XIX. COMPLIANCE WITH OTHER LAWS

47. This Consent Decree shall not be construed in any way to relieve Settling Defendant or any other person or entity from the obligation to comply with any Federal, State, or local law.

XX. <u>RETENTION OF JURISDICTION</u>

48. This Court shall retain jurisdiction of this matter for the purpose of entering such further order, direction, or relief as may be necessary or appropriate for the construction, implementation, resolution of disputes, or enforcement of this Consent Decree.

XXI. <u>EFFECTIVE DATE</u>

49. This effective date of this Consent Decree shall be the date upon which this Consent Decree is entered by the Court.

XXII. MODIFICATION

50. Any modification that materially alters a requirement of this Consent Decree must be approved by the Court.

51. Any modification to the Consent Decree, including Appendix A thereto, that does not materially alter a requirement of this Consent Decree may be authorized by written agreement between the United States and Settling Defendant, or in accordance with the dispute resolution process as provided in Section XI (Dispute Resolution). An agreed-upon modification to the "Restoration Project Schedule" in Appendix A shall not be considered to materially alter a requirement this Consent Decree.

52. The provisions of this Consent Decree are not severable. The Parties' consent hereto is conditioned upon the entry of the Consent Decree in its entirety without modification, addition, or deletion except as agreed to by the Parties.

53. Economic hardship or changed financial circumstances of the Settling Defendant shall not serve as a basis for modifications of this Consent Decree.

XXIII. LODGING AND OPPORTUNITY FOR PUBLIC COMMENT

54. The Parties agree and acknowledge that final approval by the United States and entry of this Consent Decree is subject to a thirty-day (30) period for public notice and comment in accordance with the U.S. Department of Justice policy and 28 C.F.R. §50.7. The United States reserves the right to withdraw or withhold its consent if the comments regarding the Consent Decree disclose facts or considerations, which indicate that the Consent Decree is inappropriate, improper, or inadequate. Settling Defendant consents to the entry of this Consent Decree without further notice.

XIV. VOIDABILITY

55. If for any reason the District Court should decline to approve entry of this Consent Decree in the form presented, or if the United States withdraws its consent pursuant to Section XXIII, this Consent Decree and settlement embodied herein shall be voidable by written notice to the other Party at the sole discretion of any Party to this Consent Decree, and the terms hereof may not be used as evidence in any litigation.

XV. TERMINATION

56. Settling Defendant may serve upon the United States a request to terminate the Consent Decree after Settling Defendant has made all payments required by this Consent Decree and the United States has issued the Certificate of Completion, pursuant to Paragraph 13.

57. If the United States does not agree that the Consent Decree may be terminated, Settling Defendant may invoke Dispute Resolution under Section XI of this Consent Decree. However, Settling Defendant shall not seek Dispute Resolution of any dispute, under Section XI, until ninety (90) days after service of its request for termination.

58. Termination of this Consent Decree shall not affect the covenants, reservations and effects of settlement set forth in Section XIII (Covenant Not to Sue by the United States); Section XIV (Reservation of Rights by the United States); Section XV (Covenant by Settling Defendant); and Section XVI (Effect of Settlement).

XVI. SIGNATORIES / SERVICE

59. Each undersigned representatives of Settling Defendant and the Assistant Attorney General for the Environment and Natural Resources Division of the Department of Justice and the Deputy Section Chief of the Environmental Enforcement Section of the Department of Justice certifies that he or she is fully authorized to enter into the terms and conditions of this Consent Decree and to execute and legally bind the Party he or she represents to this document

60. Settling Defendant shall identify, on the attached signature page, the name, address and telephone number of an agent who is authorized to accept service of process by mail on its behalf with respect to all matters arising under or relating to this Consent Decree. Settling Defendant hereby agrees to accept service in that manner and to waive the formal service requirements set forth in Rule 4 of the Federal Rules of Civil Procedure and any applicable rules of this Court, including, but not limited to, service of a summons.

61. This Consent Decree may be executed in counterparts and, as executed, shall constitute one agreement, binding on both of the Parties hereto.

XVII. <u>APPENDIX</u>

62. The following appendix is attached to and incorporated into this Consent Decree: "Appendix A" is the River Restoration Plan For the North Fork Roanoke River Fish Kill, dated March 2011.

XVIII. <u>FINAL JUDGMENT</u>

62. This Consent Decree and its Appendix constitute the final, complete and exclusive agreement and understanding among the Parties with respect to the settlement embodied in the Consent Decree. The Parties acknowledge that there are no representations, agreements or understandings relating to the settlement other than those expressly contained in this Consent Decree and its Appendix.

63. Upon approval and entry of this Consent Decree by the Court, this Consent Decree shall constitute a final judgment between and among the United States and the Settling Defendant. The Court finds that there is no just reason for delay and therefore enters this judgment as a final judgment under Fed. R. Civ. P. 54 and 58.

so ordered this 2 5th DAY OF April, 2012

United States District Court Judge Western District of Virginia

Case 7:12-cv-00087-SGW Document 4 Filed 04/25/12 Page 32 of 33 Pageid#: 121

THE UNDERSIGNED PARTY enters into this Consent Decree in the matter of <u>United States v.</u> <u>Blacksburg Country Club, Inc.</u>

FOR THE UNITED STATES OF AMERICA:

Date:

Date: 2/13/12

Date: 2/22/12

hur

W. BENJAMIN FISHEROW Acting Chief Environmental Enforcement Section Environment and Natural Resources Division U.S. Department of Justice P.O. Box 7611 Washington, D.C. 20044-7611

the left

JOFAN W. SITHER Senior Attorney Environmental Enforcement Section Environment and Natural Resources Division U.S. Department of Justice P.O. Box 7611 Washington, D.C. 20044-7611 202-514-5484 John.Sither@usdoj.gov

TIMOTHY J. HEAPHY United States Attorney Western District of Virginia

RICK A. MOUNTCASTLE Civil Chief Office of the United States Attorney Western District of Virginia 105 Franklin Road, S.W. Roanoke, VA 24011-2305 540-857-2250 <u>Rick.Mountcastle@usdoj.gov</u>

THE UNDERSIGNED PARTY enters into this Consent Decree in the matter of <u>United States v.</u> Blacksburg Country Club, Inc.

FOR BLACKSBURG COUNTRY CLUB, INC.:

Thomas Duetsch

General Manager Blacksburg Country Club, Inc. 1064 Clubhouse Road Blacksburg, VA 24060

If different from above, the following is the name and address of the Settling Defendant's agent for service and the name and address of the Settling Defendant's counsel. Counsel may act as agent for service.

Agent for Service

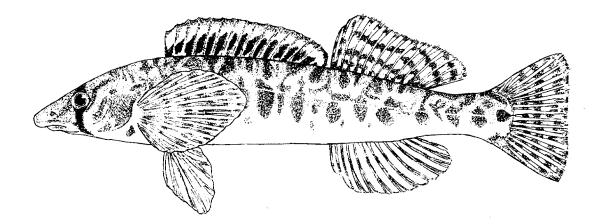
Thomas Duetsch General Manager Blacksburg Country Club, Inc. 1064 Clubhouse Road Blacksburg, VA 24060

Attorney 'huchel

Jeffery K. Mitchell LeClairRyan 1715 Pratt Drive, Suite 2700 Blacksburg, VA 24060

APPENDIX A Restoration Plan

River Restoration Plan For The North Fork Roanoke River Fish kill



Prepared by:

Blacksburg Country Club

For:

The Commonwealth of Virginia

And

The U.S. Fish and Wildlife Service

December 2011

Drawing Credit: Mike Pinder, DGIF

I. OVERVIEW

Spill Background

The Blacksburg Country Club (BCC) property is located in the headwaters of the Roanoke River watershed on the North Fork Roanoke River (NFRR). On July 9, 2007, a BCC employee filled a 150 gallon sprayer with three chemicals: Chipco Signature (dry fungicide), Syngenta Daconil ZN (liquid fungicide) and Syngenta Primo Maxx (liquid plant growth inhibitor). During the tank filling process, the dry chemical congealed and blocked the tank intake. The tank overflowed and the chemicals spilled into the adjacent NFRR. The BCC employee filling the tank walked away and was not present when the spill occurred. When the employee returned, he saw the spill and washed the spilled chemicals into a collection pipe which drained into the NFRR. On July 10, 2007, farmers, whose properties are situated downstream from the BCC property, observed numerous dead and dying fish in the NFRR and called the Virginia Department of Environmental Quality (DEQ).

Trustee Assessments

The DEQ and Department of Game and Inland Fisheries (DGIF) initiated an investigation that included the collection of water samples for analytical chemistry analysis and the completion of fish-kill count. The results of the water sample analyses collected by Virginia revealed the presence of chlorothalonil; a primary constituent of fungicides which is toxic to aquatic organisms at extremely low doses. The fish-kill count estimated that 10,335 fish were killed by the spill. Included in this estimate were 169 Roanoke logperch (*Percina rex*); which are endangered species under the Endangered Species Act. It was estimated that about 1.4 miles of the NFRR was adversely impacted by the spill. The DEQ subsequently issued a Notice of Violation to the BCC on August 8, 2007. On April 28, 2009, a Special Order by Consent was issued by the Virginia State Water Control Board.

Authority

The Comprehensive Environmental Response, Compensation and Liability Act of 1980, 42 U.S.C. §§9601-9675 (CERCLA), allows the United States, the individual states and Federally recognized Indian tribes to assert natural resource damages (42 U.S.C. §9607). In this case, the natural resource trustees (collectively the "Trustees") are the Department of Interior (DOI), acting through the U.S. Fish and Wildlife Service (Service), and the Commonwealth of Virginia. In the fall of 2007, the Trustees signed a Memorandum of Agreement that provides a framework for Trustee coordination in assessing natural resource damages, restoration planning, and restoration implementation.

Natural resources are defined in CERCLA as including; "land, fish, wildlife, biota, air, water, ground water, drinking water supplies, and other such resources belonging to, managed by, held in trust by, appertaining to, or otherwise controlled" by the natural resource trustees [42 U.S.C. §9601(16)]. The President has designated the Secretary of DOI as a Federal trustee for natural resources. Executive Order 12777, 56 Fed. Reg. 54757 (Oct. 22, 1991). The Secretary of DOI acts as a trustee for natural resources belonging to, managed by, controlled by or appertaining to the United States including their supporting ecosystems. 42 U.S.C. §9607(f) and 40 C.F.R. §300.600(b)(2). At this site, DOI is the Federal trustee for the Roanoke logperch, which is an endangered species under the Endangered Species Act, 16 U.S.C. §1531 *et seq.*, as well as their habitats and the surface water as part of the supporting ecosystem. The Roanoke logperch was listed endangered on August 18, 1989.

<u>Purpose</u>

At this time, the Trustees are not pursuing an injury assessment in accordance with the DOI Natural Resource Damage Assessment and Restoration (NRDAR) regulations at 40 C.F.R. Part 11 because it is

anticipated that the Trustees and BCC will settle the NRDA claims pursuant to a court approved consent decree. The NRDAR regulations are not mandatory [40 C.F.R. §300.615 (c)(1) (iv)]. The Trustees and BCC have worked cooperatively to develop a suite of mutually-acceptable river restoration projects (restoration projects) that will be implemented by BCC and are designed to protect and restore Roanoke logperch habitat over time on BCC property. These habitat protection and enhancement measures have been selected and designed with the primary purpose of improving water quality within the NFRR. These water quality improvements will, in turn, facilitate the improvement of natural reproduction of this vital sub-population of the Roanoke logperch. Aerial photographs of the restoration projects can be found in Appendix B attached and incorporated by reference herein and a cost estimate summary can be found in Table 12. Importantly, this work will complement several other river restoration/water quality improvement projects that have already been implemented within the NFRR watershed, upstream from the BCC property.

II. RESTORATION PROJECTS DESCRIPTIONS

Reference Cross Sections

Definition/measurement of the reference cross sections is the first step in designing Rosgen natural river channel design project. The NFRR runs through the center of the golf course and has 46-square mile drainage area. Total amount of river reach surveyed was 3,458 linear (ln) feet (ft) with 6 cross-sections included within the reach. The channel fits a Rosgen channel type B4/1c (Rosgen 1994); however, considering that the channel morphology is largely controlled by geologic structure (i.e. it is not exclusively an alluvial channel), natural channel design and the available Ridge and Valley regional curves (Keaton et al. 2005) should be used with caution.

A reference cross-section (Appendix A attached and incorporated by reference herein) was compared to U.S. Geologic Survey (USGS) regional curves for the Ridge and Valley Physiographic province (Keaton et al. 2005). Measurements were within an acceptable margin of error and used for comparison with other impacted sections of the surveyed reach (see Table 1). Other surveyed cross sections fit well within the regional curve cross-sectional area, but the cross-section selected as the reference appeared the most stable.

	Regional Curves for Maryland Valley and Ridge Physiograp		
	Cross-sectional Area (ft ²)	Depth (ft)	Width (ft)
Regional Curve	200	3.0	66.1
Section 0+70	210.4	3.0	70.2

Table 1

Assessment of the surveyed reach indicated that overall channel dimensions are within range and moderate modifications will improve stability. In-stream modifications suggested include creating/re-grading bank-full benches, point-bar grading and natural protection of the river bank toe. These are discussed in detail below. Primary actions needed include the restoration of the river riparian buffer, which is continuously mowed at this time.

General Riparian Restoration Requirements

The following shall be implemented by BCC:

Discontinuation of mowing within a minimum of 35 ft of the NFRR and restoration of at least a 35-ft wide riparian buffer throughout the river reach will be conducted to improve river bank

stability and river ecological integrity. A mixture of trees, shrubs, and herbaceous plants will be established to augment the existing riparian buffer. In places where it is not possible to develop a forested riparian buffer because tall vegetation would interfere with golf course play, a mix of deep-rooted native forbs and grasses will be established. In these areas, a minimum buffer of five to 10 ft will be established. All buffers must have clearly visible physical markers placed on the property to prevent mowing of the buffer zones. This will stabilize the river bank and would intercept potential pollutants that might run off from local portions of the golf course from fertilization and/or pesticide application. Unless otherwise agreed to by BCC and the Trustees, BCC shall plant species listed in Tables 2 to 4 which are native to Virginia. These plant species provide aesthetic value and would be ecologically beneficial to the river. Unless otherwise agreed to by BCC and the Trustees, BCC shall plant live stakes of the species listed in Table 5 for areas recently graded or difficult to plant. Additionally, exotic natives will be removed from the riparian buffers to minimize their spread including garlic mustard (*Alliaria petiolata*) and multiflora rose (*Rosa multiflora*).

Whenever river banks are regraded, they will be seeded with a native herbaceous mix, covered with straw at a rate of three square bales per 1000 ft^2 , coir fiber matting, and planted with perennials through the matting. Where the toe of the slope is disturbed, it will be stabilized with either appropriately-sized boulders or coir fiber logs staked into the river bed and the banks and planted with native wetland plants. As bridges are replaced on the golf course, the replacement bridge will be sufficiently long to provide area for flood flows under the bridge and to prevent the hardening of the river banks by bridge abutments on the bank face.

All restoration project areas must have clearly visible physical markers placed on the property to prevent impacts from the golf course maintenance activities. BCC will perform golf course maintenance in a manner which will not reduce or disrupt the continued functioning of the restoration projects. If adverse impacts to the restoration projects are unavoidable, BCC will consult with the Trustees on activities that will minimize those impacts and the appropriate restoration for lost natural resources and services.

<u>Genus</u>	<u>Species</u>	<u>Common Name</u>	
Acer	negundo	boxelder	
Amelanchier	arborea	serviceberry	
Asimina	triloba	paw paw	
Carya	cordiformis	bitternut hickory	
Cornus	alternifolia	alternate-leaf dogwood	
Diospyros	virginiana	persimmon	
Fagus	grandifolia	American beech	
Juglans	nigra	black walnut	
Liriodendron	tulipifera	tulip poplar	
Nyssa	sylvatica	black gum	
Platanus	occidentalis	sycamore	
Quercus	palustris	pin oak	
Salix	nigra	black willow	

Table 3 -	List o	of Small	Trees	and	Shrubs

Genus Species Common Name				_
Genus Species Common Name		Spanios	Common Nama	
	Genus		Common Name	
		And a state of the		_

Alnus	serrulata	hazel alder
Aronia	arbutifolia	red chokeberry
Aronia	melanocarpa	black chokeberry
Carpinus	caroliniana	musclewood
Cephalanthus	occidentalis	buttonbush
Cercis	canadensis	redbud
Cornus	атотит	silky dogwood
Cornus	florida	flowering dogwood
Hamamelis	virginiana	witch-hazel
Ilex	verticillata	winterberry
Lindera	benzoin	spicebush
Ostrya	virginiana	hornbeam
Rhus	glabra	smooth sumac
Sambucus	canadensis	elderberry
Viburnum	dentatum	arrowwood

Table 4 - List of Forbs, Grasses and Ferns

Genus	<u>Species</u>	<u>Common Name</u>
Acorus	americanus	sweet flag
Andropogon	gerardii	big bluestem
Arundinaria	gigantea	river cane
Asclepias	incarnata	swamp milkweed
Aster	novae-angliae	New England aster
Caltha	palustris	marsh marigold
Chasmanthium	latifolium	river oats
Chelone	glabra	white turtlehead
Dichanthelium	clandestinum	deer-tongue
Elymus	hystrix	bottlebrush grass
Elymus	virginicus	Virginia wild rye
Equisetum	hyemale	horsetail, scouring rush
Eupatorium	fistulosum	Joe-pye weed
Eupatorium	perfoliatum	boneset
Festuca	rubra L. ssp.	creeping red fescue
	arenaria	
Hibiscus	mocheutos	Eastern rosemallow
Helenium	autumnale	sneezeweed
Juncus	effusus	soft rush
Lobelia	cardinalis	cardinal flower
Lobelia	siphilitica	great blue lobelia
Mertensia	virginica	Virginia bluebells
Monarda	didyma	bee balm
Osmunda	cinnamomea	cinnamon fern
Osmunda	regalis	royal fern
Panicum	virgatum	switchgrass
Phlox	divaricata	woodland phlox
Phlox	paniculata	summer phlox
Podophyllum	peltatum	mayapple
Polystichium	acrostichoides	Christmas fern
Rudbeckia	laciniata	cut-leaved coneflower
Scirpus	cyperinus	wooly bulrush

Solidago	rugosa	rough-stemmed goldenrod
Sorghastrum	nutans	Indiangrass
Sparganium	americanum	American bur-reed
Verbena	hastata	blue vervain
Vernonia	noveboracensis	New York ironweed

Table 5 - List of Live Stake Material

<u>Genus</u>	Species	Common Name	
Cornus	amomum	silky dogwood	
Cornus	stolonifera	red-osier dogwood	
Salix	nigra	black willow	
Sambucus	canadensis	elderberry	
Viburnum	dentatum	arrowwood	

Restoration Project 1: Hole #3 Tee Riverbank Stabilization

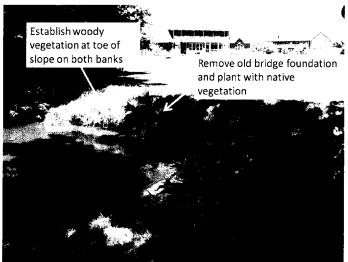


Figure 1. Proposed bank stabilization upstream of Tee #3 bridge.



Figure 2. Unstable river bank and tile drainage downstream of Tee #3 bridge.

Approximately 100 ft upstream of the bridge at Tee #3, on the north side of the river, erosion is occurring around an old concrete bridge foundation. The concrete bridge foundation will be removed from the river and the river bank planted with deep-rooted, native herbaceous vegetation. Additionally, small shrubs will be established at the river bank toe between the bridge and the upstream edge of the golf course property boundary (Figure 1). Just downstream of the #3 Tee bridge, extensive bank retreat is occurring along the southern bank due to flow expansion and turbulence around several large trees just downstream of the bridge, as well as tile drainage from the golf course (Figure 2). The section is predominantly a long pool before entering a compound bend where bedrock control occurs. A single arm rock vane of will be constructed just downstream of the bridge to redirect flow away from the south bank toward the center of the channel. The design and construction of the rock vane will follow specifications found in "The Virginia Stream Restoration and Stabilization Best Management Practices Guide" 2004 (BMP Guide),

Practice 4.1. at <u>http://www.dcr.virginia.gov/soil_and_water/documents/streamguide.pdf</u>. For example, selection of appropriate rock material must be based upon such variables as velocity, flatness (stackable), ability to tie into bank-full elevation with cut off, and the ability of footer rocks to be placed below the depth of scour. Downstream of the rock vane, the river bank will be graded and planted with native woody vegetation to reestablish bank stability. The required bank slope and measures to control the tile drainage will be determined by BCC employees and Dr. Tess Wynn, with the approval of the Trustees.

A corrugated plastic pipe discharges storm water runoff into the river on the north bank approximately 250 ft downstream of the #3 Tee bridge (Figure 3). Discharge from this culvert has created a scour pool with a gravel outlet. To minimize future erosion, the scour pool and outlet channel will be lined with riprap, underlain by filter fabric. Pool depth and the outlet channel invert will be maintained at the existing elevations to maintain the energy dissipation provided by the existing pool.



Figure 3. Corrugated plastic pipe storm drain outlet.

Table 6: Restoration Project 1 Cost Estimate Restoration Project 1	
ITEM	Estimated Cost
Grade a bankfull bench along 164 In ft of river	\$4,480
-Excavator at \$135/hr at 16 hours	
-Bulldozer/Front-end Loader at \$75/hr at 16 hours	
-Dump truck hauling at \$70/hr at 16 hours	
(Assumes that spoil will stay on BCC property otherwise add \$2,000)	
Live Stakes	\$305
-100 live stakes at \$1.25/stake	
-Labor estimated at 10 hours at \$18.00/hr	

Total Estimated Cost	\$10,619
Miscellaneous Cost at 10%	\$965
BMP Guide)	
-Rock delivery of 45-tons at \$50/ton (See Practice 4.1 of the	
-Excavator installation at \$135/hr at 5 hours	
Rock Vane	\$2,790
-Labor estimated at \$18.00/hr for 32 hours	
-50 3-gallon shrubs at \$5/shrub	
-4 BB trees at \$80/tree	
Tree and Shrub Planting	\$570
-18 tons of rip rap and placement by excavator	• - - •
Rip rap and Filter Fabric	\$545
-Labor estimated at 8 hours at \$18.00/hr	ф <i>с (с</i>
-40 bales of straw at \$5.50/bale	
-reseeded with native mix at \$40/lb at 15lb an acre	
Forbs and Grasses	\$964

Restoration Project 2: Hole #2 (Cross-Over) Riverbank Stabilization



Figure 4. Proposed bank stabilization downstream of #2 bridge.



Figure 5. Gravel bar behind #11 green.

Restoration Project 2 runs along the surveyed reach from 1,040 ft to 1,893 ft; at the start of the reach a compound bend exists that is bedrock controlled. The first bend is stable due to sycamores along the bank and the bedrock control. The second meander downstream of the bridge at Fairway #2 is actively eroding and will be re-graded and planted with deep-rooted herbaceous perennials and low woody plants that can be sheared several times per year. The meander bend will be graded to a 3:1 slope on the outside and a 7:1 slope on the inside of the meander bend. Areas not in play will be planted with native trees.

Downstream of the meander bend in the middle of Fairway #2, a gravel bar along the #11 green is increasing the channel curvature. Due to recent droughts, grass has established on the bar and is collecting sediment. Trees on the outside of the meander are holding the river in place with a few minor erosion spots. This bar will be observed to remove any woody vegetation that may promote flow deflection against the opposite river bank. The opposite bank near the #13 green is out of play and will be densely vegetated to minimize river bank migration in this area.

Restoration Project 2	
ITEM	Estimated Cost
Grade a bankfull bench along 189 ln ft of river	\$4,480
-Excavator at \$135/hr at 16 hours	
-Bulldoze/Front-end Loader at \$75/hr at 16 hours	
-Dump truck hauling at \$70/hr at 16 hours	
(Assumes that spoil will stay on BCC property otherwise add \$4,000)	
Forbs and Grasses	\$964
-reseeded with native mix at \$40/lb at 15lb an acre	
-40 bales of straw at \$5.50/bale	
-Labor estimated at 8 hours at \$18.00/hr	
Tree Planting	
-5 BB trees at \$80/tree	\$750
-70 3-gallon shrubs staggered in 5 shrub clusters at \$5/shrub	
-Labor estimated at \$18.00/hr for 12 hours	
Live Stakes	\$305
-100 live stakes at \$1.25/stake	
-Labor estimated at 10 hours at \$18.00/hr	
Miscellaneous Cost at 10%	\$650
Total Estimated Cost	\$7,149

Table 7: Restoration Project 2 Cost Estimate

Restoration Project 3: Riverbank Stabilization Along #12 Tee Box



Figure 6. Riverbank by #13 green and #12 Tees

Below cross-section 21+51 (see Appendix A, Run Cross-Section 21+51), a 176-ft long stretch of river bank on the eastern bank (#13 green) will be regraded to a 7:1 slope, where not currently vegetated with woody species, and planted with woody riparian vegetation. The costs for this portion of Restoration Project 3 are given in Table 8.

ITEM	Estimated Cost
Grade a bankfull bench along 176 ln ft of river	\$4,480
-Excavator at \$135/hr at 16 hours	
-Bulldoze/Front-end Loader at \$75/hr at 16 hours	
-Dump truck hauling at \$70/hr at 16 hours	
(Assumes that spoil will stay on BCC property otherwise add \$4,000)	
Forbes and Grasses	\$964
-reseeded with native mix at \$40/lb at 15lb an acre	
-40 bales of straw at \$5.50/bale	
-Labor estimated at 8 hours at \$18.00/hr	
Tree Planting	\$750
-5 BB trees at \$80/tree	
-70 3-gallon shrubs staggered in 5 shrub clusters at \$5/shrub	
-Labor estimated at \$18.00/hr for 12 hours	
Miscellaneous Cost at 10%	\$619

Table 8: Restoration Project 3 Riverbank Stabilization Cost Estimate

Restoration Project 4: Bank Stabilization Before Hole #12 Bridge (Tee)



Estimated Cost

Figure 7. Riverbank curvature in front of #12 Tee

Restoration Project 4 corresponds to 1,989 ft to 2,210 ft on the survey reach profile and runs between the tee boxes for Hole #12. Due to the tight radius of curvature through this section, it is necessary to utilize harder armoring methods to stabilize the banks without modifying the curvature. Large stone (boulders) will be used to reinforce the toe of the slope on the outside of the meander bend at Section 21+57. The rock size class selection will be made in accordance with Practice 4.1 of the BMP Guide. Live stakes (e.g. alder, willow) will be placed between the rocks. In addition to the toe protection, the banks

\$6,813

on the outside of the meander bend will be cut back to a 3:1 slope and planted with native woody vegetation. Where woody vegetation will interfere with the play of golf, deep-rooted herbaceous material will be used.

Restoration Project 4	
ITEM	Estimated
	Cost
Grading and rip rap placement on 95 ln ft	\$2,240
-Excavator at \$135/hr at 8 hours	
-Bulldoze/Front-end Loader at \$75/hr at 8 hours	
-Dump truck hauling at \$70/hr at 8 hours	
(Assumes that spoil will stay on BCC property otherwise add \$2,000)	
Forbs and Grasses	\$964
-reseeded with native mix at \$40/lb at 15lb an acre	
-40 bales of straw at \$5.50/bale	
-Labor estimated at 8 hours at \$18.00/hr	
Tree Planting	\$1,105
-10 BB trees at \$80/tree	
-25 3-gallon shrubs staggered in 5 shrub clusters at \$5/shrub	
-Labor estimated at \$18.00/hr for 10 hours	
Live Stakes	\$305
-100 live stakes at \$1.25/stake	
-Labor estimated at 10 hours at \$18.00/hr	
Large Boulders (See Practice 4.1 of the BMP Guide)	\$1,200
Miscellaneous Cost at 10%	\$581
Total Estimated Cost	\$6,395

Table 9: Restoration Project 4 Cost Estimate

Restoration Project 5: Bank Stabilization Just Past Hole #12 Bridge (Tee)



Figure 8. Erosion downstream of #12 Tee Bridge.

Restoration Project 5 enters the last section of river surveyed between 2,157 ft and 2,661 ft on the profile survey. Erosion is evident around the bridge the concrete bridge support is being undermined. Downstream of the bridge, the lack of riparian vegetation is allowing erosion to occur. Toe protection in the form of coir fiber logs will be installed and steep banks will be re-graded to a 3:1 slope and replanted with woody vegetation.



Figure 9. Sycamore to be removed near #12 tee box.

Additional erosion is occurring near the #12 tee due to a large sycamore tree protruding into the river (Figure 4). This tree will be removed and used to reinforce the river bank. As many roots as possible will be cut and the tree pulled down at a 30 degree angle to the river bank. The root wad will face upstream and will be pulled toward the scoured zone behind the tree which now contains a pool. The tree will be topped and a minimum of 15 ft of tree bole will be buried in the river bank. The area between the root wad and the bank will be filled in and planted with woody vegetation. The toe of the slope that is filled will be reinforced with coir fiber logs.

Restoration Project 5		
ITEM	Estimated Cost	
Grade a bankfull bench along 90 ln ft of river		\$4,480
-Excavator at \$135/hr at 16 hours		
-Bulldoze/Front-end Loader at \$75/hr at 16 hours		
-Dump truck hauling at \$70/hr at 16 hours		
(Assumes that spoil will stay on BCC property otherwise add \$2,500)		
Coir Matting with Stakes		\$1,197
-2 rolls of 120 sq. yds of coir @ \$315.00/roll		
-300 wooden stakes at \$0.45/stake)		
-Labor estimated at 24 hours at \$18.00/hr		
Tree Planting		\$1,230
-10 BB trees at \$80/tree		
-50 3-gallon shrubs staggered in 5 shrub clusters at \$5/shrub		
-Labor estimated at \$18.00/hr for 10 hours		
Forbs and Grasses		\$964
-reseeded with native mix at \$40/lb at 15lb an acre		
-40 bales of straw at \$5.50/bale		
-Labor estimated at 8 hours at \$18.00/hr		
Live Stakes		\$305
-100 live stakes at \$1.25/stake		
-Labor estimated at 10 hours at \$18.00/hr		
Tree Work to cut roots and rotate into place		\$1,500
Miscellaneous Cost at 10%		\$967
Total Estimated Cost		\$10,643

Restoration Project 6: Bank Stabilization at Fairway Cross-Over Hole #12



Figure 10. Downstream of #12 Second Bridge

Downstream of the second bridge at #12 hole, additional bank erosion is occurring due to flow expansion following the bridge. At this site, the river banks on both sides of the river will be graded to a 3:1 slope and planted with woody vegetation where practical. During grading, the channel will be narrowed from the bridge opening to the downstream riffle, providing a smooth bank transition from the bridge to the riffle to minimize the occurrence of eddies during high flows. In this transition area the bank toes will be protected using large boulders.

Restoration Project 6	
ITEM	Estimated Cost
Grade a bankfull bench along 250 ln ft of river	\$4,480
-Excavator at \$135/hr at 16 hours	
-Bulldoze/Front-end Loader at \$75/hr at 16 hours	
-Dump truck hauling at \$70/hr at 16 hours	
(Assumes that spoil will stay on BCC property otherwise add \$2,500)	
Tree Planting	\$1,590
-10 BB trees at \$80/tree	
-25 3-gallon shrubs staggered in 5 shrub clusters at \$5/shrub	
-Labor estimated at \$18.00/hr for 30 hours	
Forbs and Grasses	\$964
-reseeded with native mix at \$40/lb at 15lb an acre	
-40 bales of straw at \$5.50/bale	
-Labor estimated at 8 hours at \$18.00/hr	
Live Stakes	\$305
-100 live stakes at \$1.25/stake	
-Labor estimated at 10 hours at \$18.00/hr	
Large Boulders (See Practice 4.1 of the BMP Guide)	\$1,200
Miscellaneous Cost at 10%	\$853
Total Estimated Cost	\$9,392

Table 11: Restoration Project 6 Cost Estimate

III. MONITORING, RESTORATION PROJECTS TIME-LINE, AND BUDGET SUMMARY

The objective of any monitoring plan is to ensure that the project goals are met; therefore, monitoring requirements are established to quantitatively link project goals and outcomes. The main goals of the BCC restoration plan are to improve the riparian buffer and minimize streambank erosion along the reach of the NFRR that runs through the BCC. It is anticipated that these local improvements will improve water quality and habitat for the Roanoke log perch in the NFRR. However, water quality, as well as benthic macroinvertebrate and fish communities, reflect the conditions of the entire watershed and are not necessarily indicative of the success of local resource management actions (Ranganath et al., 2009). Therefore, monitoring by the BCC will consist of measures that directly reflect the success of the management actions. For riparian restoration projects this will consist of monitoring vegetation survival in restored/enhanced buffer areas. For streambank stabilization projects, monitoring will consist of surveying of monumented cross sections. Both cross section and longitudinal surveys will be conducted for the stream reach with the cross vane.

Monitoring and Corrective Action Measures

A monitoring plan and corrective action measures will be an integral part of specific restoration project actions contained within this restoration plan. The specific restoration actions presented in this restoration plan will be monitored by BCC and included in the monitoring report. Evaluation and corrective action techniques, time tables, and allocation of funding for the monitoring and corrective action portion of any restoration project are considered to be restoration project-specific. The restoration projects will include specific monitoring and corrective as follows.

Monitoring

Monitoring by BCC will be conducted after the completion of each restoration project over a period of 10 years. BCC will submit a monitoring report to DEQ and the Service by December 1 of years 1, 2, 3, 4, 6, 8, 10 after the completion of each restoration project. For example, if restoration project 2 is completed in November 2013, the first (Spring and Fall) monitoring report for restoration project 2 will be due December 15, 2014. Each monitoring report will cover those restoration projects which are due to be reported upon and will be inclusive of all 6 projects as each is completed. BCC grants to the Trustees, and their representatives, access to the restoration projects for purposes of planning and monitoring the restoration projects.

BCC will incorporate the six restoration projects into its written maintenance practices and nutrient management plan. The maintenance practices and nutrient management plan will include the buffer zones as they relate to mowing, fertilizer application, and herbicide spraying. These practices will be accomplished in accordance with the Nutrient Management Plan that was agreed to by BCC in the April 28, 2009, Special Order by Consent issued by the DEQ/State Water Control Board in lieu of certain civil charges in connection with the August 8, 2007, Notice of Violation W2007-08-001. In general, as per the BCC's nutrient management plan, a 35 ft buffer of at least 6-12 inch tall grass will be maintained around all river banks. Nutrient application setbacks are approximately 50 ft from surface water, but may be applied closer to surface waters when appropriate erosion and sediment control devises are in place for non-vegetated areas and when fully vegetated buffer zones are maintained. In the latter instance (fully vegetated buffer in place), Nitrogen (N) and Phosphorous (P) fertilizers will be applied no closer than 35 ft to surface waters. The use of fertilizers with slow release nitrogen will be used.

Monitoring Requirements

Monitoring will generally follow that outlined in the *Stream Channel Reference Sites: An Illustrated Guide to Reference Sites (*Harrelson, Cheryl C; Rawlins, C. L.; Potyondy, John P. 1994. Stream channel reference sites: an illustrated guide to field technique. Gen. Tech. Rep. RM-245. Fort Collins, CO: U.S. Department of Agriculture, Forest Service, Rocky Mountain Forest and Range Experiment Station. 61 p.).

<u>Timing</u>. Monitoring activities shall occur during the growing season, and at least once during the 1^{st} , 2^{nd} , 3^{rd} , 5^{th} , 7^{th} and 10^{th} growing seasons following the completion of each project. After Year 3, physical monitoring of river condition (e.g. longitudinal profiles, cross-sections, channel width and depth) may be conducted outside of the growing season.

In addition, monitoring shall adhere to the following general schedules:

a) For any year in which planting was conducted, monitoring of woody vegetation shall take place no earlier than October and at least 6 months following planting;

b) Monitoring of vegetation (herbaceous and woody species) shall be conducted during the growing season.

c) If all performance criteria have not been met in the 10th year, then a monitoring report shall be required for each consecutive year until two sequential annual reports indicate that all criteria have been successfully satisfied.

d) Submittal of a final monitoring report (typically prepared the 10^{th} growing season following completion of construction activities, including planting) shall be required.

The river monitoring program shall follow the guidelines established below:

Within one week after any storm event that meets or exceeds a one-year, 24-hour duration, as determined by the onsite rain gauge or the nearest National Weather Service station the river(s) shall be visually inspected for damages. Any damage noted shall be reported to the U.S. Army Corps of Engineers, the Service and DEQ in writing within one week of inspection, with supporting photographs, and accompanied by a remediation plan. Photographs and narrative shall be utilized to summarize performance and necessity of remediation efforts in the next monitoring report.

1. River Channel Preservation- For the linear footage where no instream work was accomplished (regardless of riparian buffer activities), the following monitoring shall occur:

Permanent cross-sections shall be established to ensure that the same locations are used each monitoring year. A minimum of one cross-section per 1000 linear feet will be required. Total number required will vary depending on project length and complexity and shall be determined by the BCC, the Service and DEQ. Additional cross-sections may be required to show areas where aggradation, degradation, erosion, and mid-channel bars have developed.

The following will be documented at each cross-section:

- Ground level photographs shall be provided with each monitoring report for the purpose of documenting vegetation and river stability. The photographs will be taken annually during November or December of that monitoring year at representative cross-sections and will clearly show the channel upstream and downstream, the riparian buffer area, and each river bank.
- Cross-sectional measurements shall include riverbanks, riverbed, water surface, bankfull, and adjacent floodplain elevations.

• The same cross section for all previous monitoring years will be overlain on this cross section.

2. River Enhancement - For the linear footage of river with river enhancement activities (as defined in Section II), the following monitoring will occur in addition to those outlined for river restoration project areas:

Permanent cross-sections shall be established to ensure that the same locations are used each monitoring year. Representative cross-sections (with permanent markers established during the first monitoring interval) will be surveyed at intervals on a representative sample of riffles and pools. The total number required will vary depending on project length and complexity and shall be determined by the BCC, the Service and DEQ. Additional cross-sections may be required to show areas where aggradation, degradation, erosion, and mid-channel bars have developed. a) Sample plots for river bank vegetation (10 square feet in size) shall be located on each bank 100 feet upstream or downstream of each cross-section where riverbank plantings were completed. Sampling shall be conducted in accordance with Appendix E attached and incorporated by reference herein;

b) Beginning with Year 2, The U.S. Forest Service Stream Reach Inventory and Channel Stability Evaluation (Pfankuch, 1975) will be performed at each permanent cross-section and additional locations to provide a representative assessment.

3. River Enhancement with Structures: Photo documentation will be provided for each structure depicting the full width, length, and landscape position so that all portions of the structure are visible. For the linear footage of river with river enhancement with structures activities (as defined in Appendix C attached and incorporated by reference herein), the following monitoring will occur in addition to those outlined for river restoration project areas: a) Each instream structure shall have the following data collected:

- i. Photographs documenting structural integrity and function
- ii. Surveyed profile documenting invert elevation

Monitoring Report Requirements

Monitoring reports shall include at a minimum the following information:

1. A Title page indicating the site name, phase (if applicable), monitoring year, any requested action and Preparer identification (name, address, phone number and email address).

2. Ground level photographs as described in Appendix D, attached and incorporated by reference;

3. A detailed narrative summarizing the condition of the restoration and all regular maintenance and monitoring activities;

4. A drawing based upon the grading plans of the BCC property that depicts topography, and the location of sampling plots, cross-section, and permanent photo stations;

5. For preservation activities including buffer preservation, photographic documentation and discussion of visual observations;

6. For buffer restoration/enhancement/reestablishment: Results of vegetation survey including per plot reporting of all herbaceous species present (with corresponding estimate of percent cover, indicator status, native status, planted/volunteer category for each species), all woody species

present (with corresponding indicator status, native status, planted/volunteer category, percent cover of bare ground and/or open water, dominant species identification, percent cover and/or stem count of non-native or invasive species in each vegetation layer, species richness, percent non-native/invasive vegetation in each vegetation layer, survival rate of planted vegetation, woody stem density by species in sample plot and by acre, an estimate of natural revegetation, average height of woody species in each sample and percent change in height since previous monitoring event in accordance with the appropriate success standards; and If the oak (*Quercus*) is one of the species planted by BCC then the monitoring report shall also include the number and species of *Quercus* (sp) rated FAC (facultative) or wetter (excluding FAC) in each sample plot (counts and numbers per acre);

7. For river preservation, enhancement, and restoration activities, monitoring reports shall present yearly data in tabular and graphical format comparing as-built, current, and previous years monitoring data. Monitoring reports shall include a discussion of any deviation from as-built or previous year's data.

8. A corrective action plan, if necessary, which shall include any proposed actions or maintenance activities, a schedule, and a monitoring plan (e.g., the control of undesirable species, the repair of a damaged water control device, the replacement of damaged, planted vegetation, etc.).

9. All reports shall contain the following signed certification statement:

"I certify under penalty of law that this document and all attachments were prepared under my direction or supervision in accordance with a system designed to assure that qualified personnel properly gather and evaluate the information submitted. Based on my inquiry of the person or persons who manage the system, or those persons directly responsible for gathering the information, the information submitted is, to the best of my knowledge and belief, true, accurate, and complete. I am aware that there are significant penalties for submitting false information, including the possibility of fine and imprisonment for knowing violations."

10. As-Built Report: An as-built report shall be submitted within 60 days of completion of each project. The report shall include:

a) plan view of the constructed/restored rivers, and adjacent buffers with location of all permanent sampling stations, photo stations, monitoring wells, instream and river bank structures, and all permanent cross-sections and profiles;

b) photographs of the completed project taken from permanent photo stations. Photos from each station must be grouped with corresponding photos from previous monitoring reports;

c) profiles of instream structures, cross-sections, and longitudinal river profiles taken from permanent locations and compared to design plans;

d) pebble counts and summary geomorphologic data;

e) Planting zones, phases, and densities;

f) As-built elevations.

11. Each monitoring report will include detailed resource documentation, tables summarizing attainment of success criteria.

12. Any additional information required to adequately characterize site conditions (as needed).

Success Criteria

The overall goal for the river restoration is to ensure that the dimension, pattern, and profile of the river enhancement and restoration areas: 1) remain within the natural range of variability present in the reference data

obtained for the design; 2) remain stable; 3) exhibit appropriate habitat diversity; and 4) have healthy viable riparian buffers <u>that reduce or eliminate sedimentation and non-point source nutrient run-off</u>. In addition, restoring appropriate biological diversity and integrity should be the aim of any project.

(a) RIVER PRESERVATION AREAS

For the linear footage of river in which no instream or bank work is accomplished, but river preservation is done (regardless of riparian area activities) (as defined in Appendix C attached and incorporated by reference herein), the following success criteria will apply:

Dimension

The analysis of representative riffle cross-sections shall indicate that they have not aggraded, degraded, widened, or narrowed to the point where they have become unstable or will cause instability. The following measurements will be used to aid in making this determination each monitoring year:

1. The Width / Depth Ratio Stability Rating (measured Width / Depth Ratio divided by the approved as-built Width / Depth Ratio) shall not be greater than 1.3. If the channel is incising, then the Width / Depth Ratio Stability Rating shall not be less than 0.7.

2. The Bank Height Ratio shall not increase or decrease by an amount greater than 0.2 of the approved as-built Bank Height Ratio.

Other measurements to consider include cross-sectional (bankfull) area of the channel, floodprone elevation, bankfull elevation, floodprone width, entrenchment ratio, mean depth, bankfull width, and hydraulic radius. It may be useful to consider paired cross-sections of riffles and pools, with at least one pair per reach and river channel type. Useful depictions include pool width ratio and pool depth ratios.

(b) RIVER ENHANCEMENT

For the linear footage of river with river enhancement activities (as defined in Appendix C attached and incorporated by reference herein), the following success criteria will apply in addition to those outlined in Appendix E attached and incorporated by reference herein:

River Reach Stability

The analysis of the riverbank from the top of the bank to the ordinary high water mark shall indicate a significant amount of natural protection to prevent riverbank erosion that could jeopardize the stability of the riverbank or the river reach.

The following measurements will be used to aid in making this determination each monitoring year:

1. Where riverbank plantings are undertaken: The numbers of live stakes, planted, or volunteer woody species providing bank stabilization from the top of bank to ordinary high water mark shall be at least one (1) living stem per 50 square feet per river edge along the bank by the end of the first growing season following planting and maintained each monitoring year until canopy coverage is 50% for any identified reach. Canopy coverage shall be at least 50% each monitoring year thereafter.

- 2. Native non-invasive herbaceous plant coverage shall be at least 80% by the end of the first growing season, and at least 80% each monitoring year thereafter, until canopy cover exceeds 30%. Any seeds used for plant establishment should conform to Virginia Seed Law (Sections 3.1-262 Code of Virginia) and Virginia Seed Regulations (2 VAC 5-290-10 et. seq) and shall be free of tall fescue, Bermuda grass, and other allelopthic turf grass species, as well as plant species on the Virginia Department of Conservation and Recreation's Invasive Alien Plant List.
- 3. The individual Index Values of the Bank Erodibility Hazard Index (BEHI) rating for any identified reach shall be equal to or less than the previous year's Index Value. In addition, the Total Score shall be equal to or less than the previous year's Total Score, and shall have a Total Score of "Moderate" by Monitoring Year 3, and a Total Score of "Low" by Monitoring Year 5, and maintained at "Low" throughout the remainder of the monitoring period.
- 4. The U.S. Forest Service Stream Reach Inventory and Channel Stability Evaluation (Pfankuch, 1975) rating shall be "Good" each monitoring year, beginning with Year 2.

Pattern

The analysis of the plan-view survey or field measurements shall indicate that the river is not migrating significantly to the point where it will cause significant bank erosion and cause instability.

The following criteria will be used to aid in making this determination each monitoring year:

- 1. The sinuosity of the river does not increase or decrease by an amount greater than 0.1 of the approved as-built pattern.
- 2. The thalweg of each channel cross-section does not move by more than 10% of the width of the approved as-built channel width in any given year.
- 3. The Radius of Curvature / Bankfull Width Ratio does not increase or decrease by an amount greater than 0.2 of the as-built condition. For instance, if the as-built ratio is 3.0, the acceptable ratio shall be 2.8 to 3.2 remain within the range of variability present in the reference data

(c) RIVER ENHANCEMENT WITH STRUCTURES

For the linear footage of river with river enhancement with structures activities (as defined in Appendix C attached and incorporated by reference herein), the following success criteria will apply: Structures

The analysis of each instream structure shall indicate that it is performing its intended function, and not adversely affecting the river. The following measurements will be used to aid in making this determination each monitoring year:

- 1. Absence of under cutting, washing around, or erosion of the bank or riverbed associated with any instream structure, excluding any minor channel scour within the thalweg immediately downstream of a structure caused by its intended redirection of flow.
- 2. The invert elevation (controlling elevation) of the header rocks or logs of any vane, j-hook, cross-vane, W-weir, or other structure shall not vary more than 0.2 feet from the approved as-built.

Materials (if applicable)

The analysis of the pebble count data shall not show a significant change in streambed materials to the point that indicates a shift in bedload material due to stream instability. The following measurement will be used to aid in making this determination each monitoring year:

The D50 size particle remains within its approved as-built size class (silt, sand, gravel, cobble, or boulder)

(d) RIVER RESTORATION

For the linear footage of river with river restoration activities, the following success criteria will apply:

Profile

The analysis of the longitudinal profile shall indicate that the bed elevation has neither aggraded nor degraded to the point where it will cause instability.

The following criteria will be used to aid in making this determination each monitoring year:

The analysis of the longitudinal profile does not indicate significant alterations in the locations, depths, and slopes of river features (riffle, run, pool, and glide)

The analysis of the pebble count data shall not show a significant change in riverbed materials to the point that indicates a shift in bedload material due to river instability.

The D50 size particle shall remain within its approved as-built size class (silt, sand, gravel, cobble, or boulder).

Restoration Project Schedule

The Roanoke Logperch spawning period occurs in April and May each year. As such, no work can occur in the NFRR between March 15 and June 30 of each year. With this in mind, the following schedule provides implementation time frames relative to each restoration project. BCC will be responsible for obtaining the necessary permits and compliance with all other regulatory requirements and issues related to work within the river and along the river banks. If approval of any required permit is delayed notwithstanding BCC's timely submission of all application materials, or for any reason beyond the control of BCC, the Service agrees to renegotiate in good faith any implementation time frames affected by the delay. There are no objections to BCC working with DGIF or other agencies as any landowner would do for assistance with permitting, compliance and regulatory requirements.

The six restoration projects being undertaken are designed to occur in stages from where the NFRR enters the BCC's property. Project three will commence first. Project one will be done last as it is deemed the most complicated project. Should there be an opportunity, it is permissible to accelerate the timeline and complete restoration projects sooner than the projected completion dates. Notwithstanding, all restoration projects should be complete by the end of 2016. Monitoring will continue for no less than ten years after project completion.

Restoration project 1 - Dates:

• Planning for this restoration project will take place by December 1, 2015. Actual river bank and vegetation work will be complete by November 15, 2016.

Restoration Project 2 – Dates:

• Planning for this restoration project will take place by December 1, 2012. Actual river bank and vegetation work be complete by November 15, 2013.

Restoration Project 3 – Dates:

• Planning for this restoration project will take place by March 1, 2012. Actual river bank and vegetation work be complete by November 15, 2012.

Restoration Projects 4 and 5 – Dates:

• Planning for these two restoration projects will take place by December 1, 2013. Actual river bank and vegetation work be complete by November 15, 2014.

Restoration Project 6 – Dates:

• Planning for this restoration project will take place by December 1, 2014. Actual river bank and vegetation work will be complete by November 15, 2015.

Budget Considerations

Heavy machinery work will take slightly longer than normal due to the sensitive nature of the golf course greens and ability to move spoil off site. Disposal of cut soils and sediments must be placed away from all of the grading sites.

Costs reflected in this restoration plan are estimates. Table 12 summarizes estimated costs for each restoration project and provides a grand total to restore the targeted reach of the NFRR through BCC property. BCC shall perform the work described in the restoration plan even if the estimated costs are different from those listed in this restoration plan.

Case 7:12-cv-00087-SGW Document 4-1 Filed 04/25/12 Page 23 of 42 Pageid#: 145

Table 12: Total Estimated Restoration Projects Costs

Total Estimated Cost	\$51,011
Project 6 – Bank Stabilization at Fairway Cross-over Hole #12	\$9,392
Project 5 – Bank Stabilization Just Past Hole #12 Bridge (Tee)	\$10,643
Project 4 – Bank Stabilization Before Hole #12 Bridge	\$6,395
Project 3 – River bank Stabilization by #13 Green	\$6,813
Project 2 – Hole #2 Cross-over River bank Stabilization	\$7,149
Project 1 – Hole #3 Tee River bank Stabilization	\$10,619

.

IV. REGULATORY COMPLIANCE

National Environmental Policy Act (NEPA), 42 USC §§ 4321, et seq. 40 CFR Parts 1500-1508, 43 CFR Part 46

Congress enacted NEPA in 1969 to establish a national policy for the protection of the environment. NEPA applies to Federal agency actions that affect the human environment. NEPA established the Council on Environmental Quality (CEQ) to advise the President and to carry out certain other responsibilities relating to implementation of NEPA by Federal agencies. Restoration of natural resources under CERCLA must comply with NEPA and the CEQ regulations implementing NEPA. In addition, DOI must follow its NEPA procedures at 43 CFR Part 46, its Bureau-specific NEPA procedures at Part 516 of the Departmental Manual (DM) Chapters 8-15 and bureau guidance. (73 FR 61292 (10/15/2008)).

The BCC has integrated this Plan with the NEPA process to comply with those requirements. This integrated process allows the BCC to meet requirements of CERCLA and NEPA concurrently. The Plan was intended to accomplish NEPA compliance by summarizing the current environmental setting and describing the purpose and need for restoration action Categorical exclusions are classes of actions which do not individually or cumulatively have a significant effect on the human environment. Categorical exclusions are not the equivalent of statutory exemptions. If exceptions to categorical exclusions apply under 43 CFR 46.210, the Departmental categorical exclusions outlined at 43 CFR 46.210, the following actions are designated categorical exclusions under 516 DM 8.5, unless the action is an exception to the categorical exclusion:

(3) The construction of new, or the addition of, small structures or improvements, including structures and improvements for the restoration of wetland, riparian, inriver, or native habitats, which result in no or only minor changes in the use of the affected local area. The following are examples of activities that may be included.

i. The installation of fences.

ii. The construction of small water control structures.

iii. The planting of seeds or seedlings and other minor revegetation actions.

iv. The construction of small berms or dikes.

(6) The reintroduction or supplementation (e.g., stocking) of native, formerly native, or established species into suitable habitat within their historic or established range, where no or negligible environmental disturbances are anticipated.

(8) Consultation and technical assistance activities directly related to the conservation of fish and wildlife resources.

(11) Natural resource damage assessment restoration plans, prepared under sections 107, 111, and 122(j) of the Comprehensive Environmental Response Compensation and Liability Act (CERCLA); section 311(f)(4) of the Clean Water Act; and the Oil Pollution Act; when only minor or negligible change in the use of the affected areas is planned.

Endangered Species Act (ESA), 16 USC §§ 1531, et seq., 50 CFR Parts 17, 222, 224

Under the ESA, the Service publishes a list of endangered and threatened species. Section 7(a) (1) of the ESA directs all Federal agencies to conserve endangered and threatened species and their habitats and encourages such agencies to utilize their authorities to further these purposes. Section 7(a) (2) of the ESA requires that Federal agencies shall, in consultation with the Service/NFMS, insure that any action authorized, funded, or carried out is not likely to jeopardize the continued existence of any endangered and threatened species or result in the destruction or adverse modification of designated critical habitat.

National and State Historic Preservation Acts

The restoration area under consideration by this plan is a golf course and is devoid of cultural resources. The restoration actions outlined in this Plan will not affect any known National Historic Site or any known nationally significant cultural, scientific or historic resources.

Virginia Erosion and Sedimentation Law

In Virginia, there are approximately 170 local erosion and sediment control programs. They work to prevent soil erosion, sedimentation, and runoff from land-disturbing activities. These problems can damage public and private properties, waters, river channels, and other natural resources. One way Virginia Department of Conservation and Recreation and local government employees fight erosion and sedimentation is by implementing the Virginia Erosion and Sediment Control (ESC) Law. Virginia was one of the first states to tackle this problem. The ESC law encourages land developers to consider soil erosion and sediment control a routine part of development. Local authorities must approve a riparian project's erosion and sediment control plan before land can be cleared or excavated. Clearly, erosion and sediment control practices and principles help owners protect their land and water resources. Some agricultural practices and engineering operations, along with other activities such as mining and silviculture, are exempt. Projects disturbing less than 10,000 square feet are usually exempt unless a local ordinance has lowered that limit. This information will be forwarded to restoration project proponents for consideration.

Virginia Solid and Hazardous Waste Management

Any soil or sediment that is suspected of contamination, or wastes that are generated, must be tested and disposed of in accordance with applicable Federal, state, and local laws and regulations. This applies to soils that are disturbed by restoration endeavors contemplated in this Plan. The DEQ does not suggest that additional soils be removed. The laws which might apply to contaminated soils encountered in Plan implementation include, but are not limited to, the Virginia Hazardous Waste Act (*Virginia Code* sections 10.1-1400 *et. sec.*, the Virginia Hazardous Waste Management Regulations (9 VAC 20-60), and the Virginia Regulations for the Transport of Hazardous Materials (9 VAC 20-110).

Clean Water Act

BCC will be responsible for obtaining all necessary 404 permits from DEQ and/or the US Army Corp of Engineers and/or any other governmental agency, for any proposed in-stream restoration work.

V. PREPARERS AND PERSONS CONSULTED

Blacksburg Country Club

Tom Duetsch, General Manager Lee Daniels, Board Member Dr. Tess Wynn, Virginia Tech

Department of Interior

Fish and Wildlife Service John Schmerfeld, NRDAR Biologist, Virginia Field Office David Byrd, Fish and Wildlife Biologist, Virginia Field Office Cindy Schulz, Project Leader, Virginia Field Office Dr. Susan Lingenfelser, Contaminants Program Leader, Virginia Field Office Anne Condon, NRDAR Biologist, Virginia Field Office

Commonwealth of Virginia

Department of Environmental Quality Melanie Davenport, Director of Enforcement Jerry Ford, Enforcement

Department of Game and Inland Fisheries

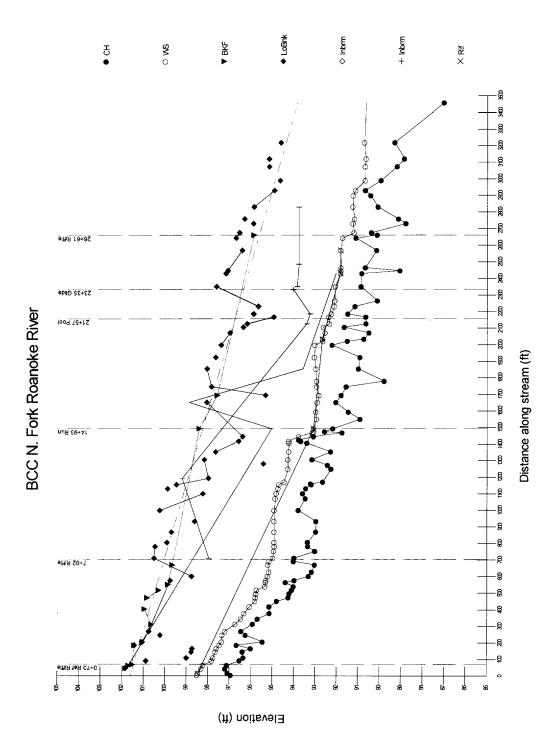
Mike Pinder, Regional Biologist Brian Watson, State Malocologist Bill Bennett, Landowner Incentive Program Biologist

VI. REFERENCES

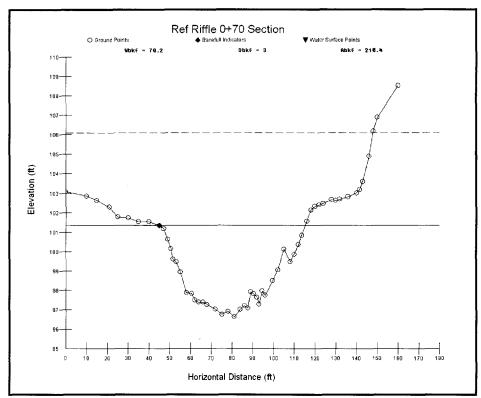
- Fischer, R. A., and Fischenich, J.C. 2000. "Design recommendations for riparian corridors and vegetated buffer strips," *EMRRP Technical Notes Collection*. (ERDC TN-EMRRP-SR-24). U.S. Army Engineer Research and Development Center: Vicksburg, MS. www.wes.army.mil/el/emrrp
- Keaton, J.N., Messinger, Terence, and Doheny, E.J. 2005. <u>Development and analysis of regional</u> <u>curves for rivers in the non-urban Valley and Ridge Physiographic Province, Maryland,</u> <u>Virginia, and West Virginia:</u> U.S. Geological Survey Scientific Investigations Report 2005-5076
- Lee, K. H., T. M. Isenhart, and R. C. Shultz. 2003. Sediment and nutrient removal in an established multi-species riparian buffer. *Journal of Soil and Water Conservation* 58(1): 1-8.
- Mueller-Dombois, D., and H. Ellenberg 1974. <u>Aims and Methods of Vegetation Ecology</u>. John Wiley and Sons, New York.
- Pfankuch, D. J. 1975. Stream reach inventory and channel stability evaluation-A watershed management procedure. US Department of Ag. Forest Service, Intermountain Forest and Range Experiment Station. Ogden.
- Reed, P.B., Jr. 1988. National List of plant species that occur in wetlands: National summary. U.S. Fish and Wildl. Serv. Biol. Rep. 88(24). 244 pp.

Rosgen, D. L. 1994. A classification of natural rivers. Catena 22: 169-199

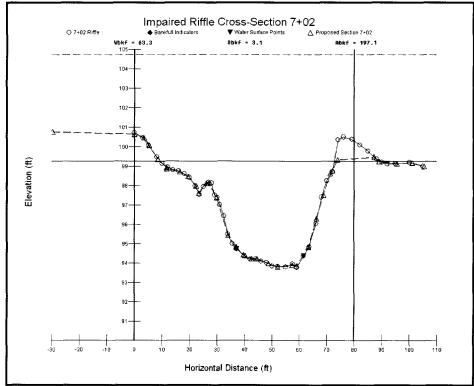
Appendix A



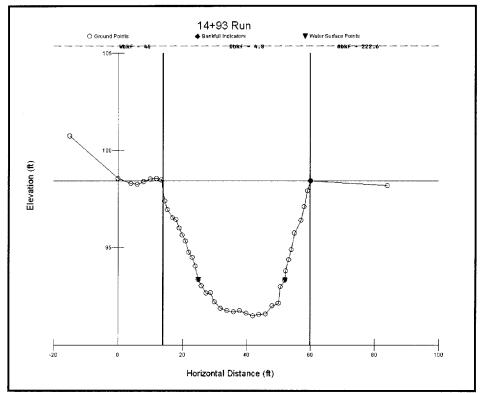
BCC North Fork Roanoke River Longitudinal Profile



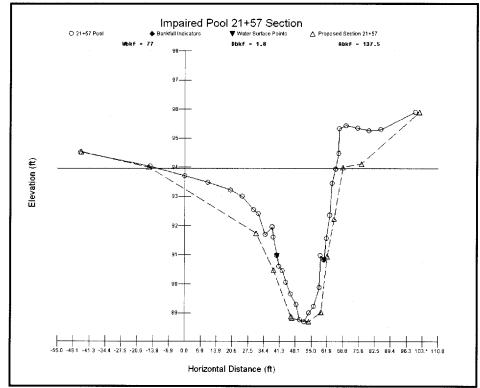
Reference Riffle Cross-Section



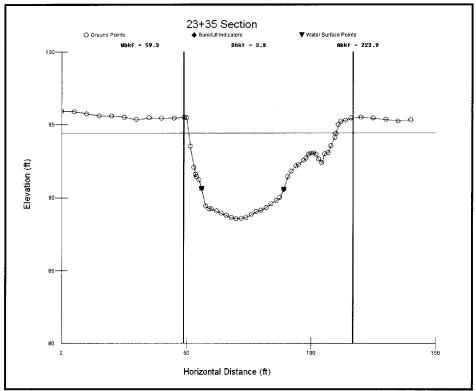
Riffle Cross-Section 7+02

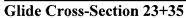


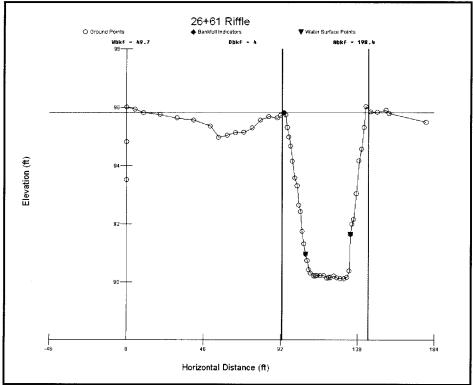




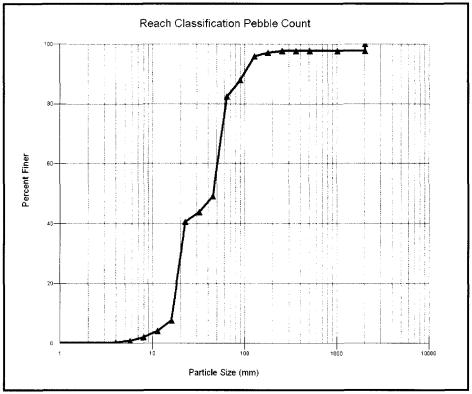
Pool Cross-Section 21+57

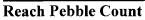


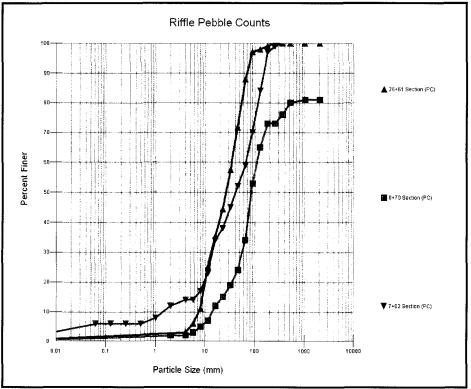




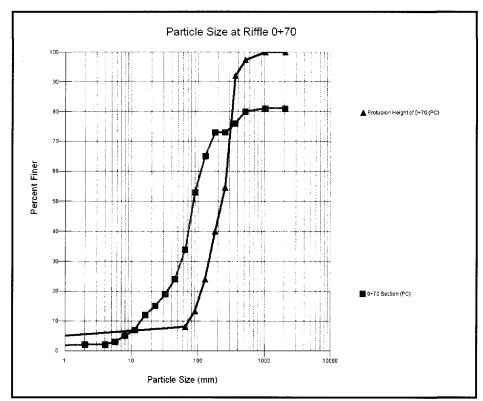
Riffle Cross-Section 26+61







Riffles Pebble Count Overlain



Reference Riffle Pebble Count and Protrusion Height Measurements

<u>APPENDIX B</u>



Project #1 - Hole #3 Tee Streambank Stabilization

Project #2 - Hole #2 Cross-over Streambank Stabilization


I

I

I

T

L



Project #5 - Bank Stabilization Just Past Hole #12 Tee Bridge

Project #6 -Streambank Stabilization At Fairway Cross-over Hole #12

APPENDIX C Definitions

RIVER PRESERVATION –Protection of ecologically important rivers through the implementation of appropriate physical mechanisms. Preservation includes the protection of riparian areas adjacent to rivers as necessary to ensure protection or enhancement of the overall river. The river system must be a high quality, relatively undisturbed system that requires little or no enhancement activities.

RIVER ENHANCEMENT

River Enhancement, Habitat, and Bank Stabilization – Enhancement activities include physical alterations to the channel that do not constitute Restoration but directly augment channel stability, water quality, and stream ecology in accordance with a reference condition, where appropriate. These activities may include in-stream and/or riverbank activities, but fall short of restoring one or more of the geomorphic variables: dimension, pattern and profile. Included in Stream Enhancement are habitat structures, bio-remediation activities, riverbank plantings (below top of bank), and creation of bankfull benches.

River Enhancement with Structures - This activity includes structures that are specifically designed and result in grade control and/or bank stabilization. Accepted structures include, but are not limited to cross-vanes, j-hook vanes, native material revetments, W rock weirs, rock vortex weirs, log-vanes, constructed riffles, and step-pools. These structures may be created out of appropriate sized rock or logs, boulders or cobbles based on the size of the river and the flow regime.

RIVER RESTORATION - Converting an unstable, altered, or degraded river corridor, including adjacent riparian zone (buffers) and flood-prone areas, to its natural stable condition considering recent and future watershed conditions. This process should be based on a reference condition/reach for the river valley type and includes restoring the appropriate geomorphic dimension (cross-section), pattern (sinuosity), and profile (channel slopes), as well as reestablishing the biological and chemical integrity, including transport of the water and sediment produced by the river's watershed in order to achieve dynamic equilibrium.

APPENDIX D

Monitoring Requirements

Timing. Monitoring activities shall occur during the growing season, and at least once during the 1st, 2nd, 3rd, 5th, 7th and 10th growing seasons following completion of grading. After Year 3, physical monitoring of river condition (e.g. longitudinal profiles, cross-sections, channel width and depth) may be conducted outside of the growing season

In addition, monitoring shall adhere to the following schedules:

(a)For any year in which planting was conducted, monitoring of woody vegetation shall take place no earlier than October and at least 6 months following planting;

(b)Monitoring of vegetation (herbaceous and woody species) shall be conducted during the growing season.

(c) If all performance criteria have not been met in the 10th year, then a monitoring report shall be required for each consecutive year until two sequential annual reports indicate that all criteria have been successfully satisfied.

(d) Submittal of a final monitoring report (typically prepared the 10th growing season following completion of construction activities, including planting) shall be required.

The monitoring program for upland buffer preservation areas shall consist of:

Visual Observations: Visual observations shall be provided with each monitoring report through a written discussion of the buffer condition, any significant changes to the buffer, and photographic documentation, as necessary to further describe the buffer condition. Visual observations including name of the observer and date of the observation shall also be noted on the As-Built drawings

The monitoring program for upland buffer restoration/establishment/reestablishment areas shall consist of:

1. Visual Description. Visual descriptions shall be provided with each monitoring report by one of the following means: (i) ground level photographs, taken facing north, south, east and west, from stations located adjacent to each vegetation plot [permanent markers shall be established to ensure that the same locations (and view directions) are monitored in each monitoring period], or (ii) one color aerial photograph (8" x 10" or larger) depicting the entire site. An aerial photograph should be taken after site construction (including planting) and again in the 3rd and 7th vear following final grading

2. Vegetation. Sample plots shall be located on a stratified random basis over the site in order to sample all habitat areas of buffer at locations adjacent to each photo location marker. The following minimum numbers of samples will be required:

If the buffer area is < 5 acres, then a minimum of 3 plots/acre is necessary

If the buffer area is > 5 acres but less than 20 acres, then a minimum of 2 plots/acre is necessary. If the buffer area is > 20 acres, then a minimum of 1 plot/acre is necessary

However, all cells, fields, or blocks shall be sampled.

Each plot shall be of a size no less than 400 square feet for woody plants and 3'x3' for herbaceous plants (or circular with approximately the same surface area). Alternative sampling methods (for instance use of point-line, point frame, or line-intercept sampling techniques; use of species-area curves or sample size analyses to establish numbers of samples, etc.) may be submitted for Trustees' review and approval. The vegetation data shall be collected in each sample plot during the growing season and shall include:

(a) For herbaceous plots, identification of all herbaceous species found in the sampling plot (with corresponding estimate of percent cover, indicator status, native status, planted/volunteer category for each species), and the percent of bare ground and open water.

(b) For woody plots, identification of all live woody species found in the sampling plot (with corresponding indicator status, native status, planted/volunteer category, stem count, extrapolated stems/acre), number of dead stems.

(c) Vegetation species identification by common and scientific name;

(d) Estimates of percentage cover overall, and for each species utilizing the following cover classes:

Description	Range	Midpoint
Cover class 1	1 – 5	2.5
Cover class 2	6 – 25	15
Cover class 3	26 - 50	37.5
Cover class 4	51 – 75	62.5
Cover class 5	76 – 95	85
Cover class 6	95 - 100	97.5

Cover class, range and midpoint used in data analysis.

*Mueller-Dombois and Ellenberg (1974).

;

Cover class data shall be relativized within each plot to 100% cover to allow for comparison between plots of varying sizes

(c) Identification of dominant species in each vegetation stratum

(d) Species Richness – the number of species found at the site at time of data collection (include all species found in a plot with individual % cover estimates)

(f) Survival of planted species (per plot and per acre); and

(g) Percent cover and/or stem count of non-native or invasive species in each vegetation layer,

(h) Average height of planted woody species in each sample plot and percent change in height

by species since previous monitoring event

The monitoring program for rivers shall follow the guidelines established below:

Within one week after any storm event that meets or exceeds a 1-year, 24-hour duration, as determined by the onsite rain gauge or the nearest National Weather Service station the river(s) shall be visually inspected for damages. Any damage noted shall be reported to the Army Corps of Engineers, the Service and DEQ in writing within 1 week of inspection, with

supporting photographs, and accompanied by a remediation plan. Photographs and narrative shall be utilized to summarize performance and necessity of remediation efforts in the next monitoring report.

1. River Channel Preservation - For the linear footage where no instream work was accomplished (regardless of riparian buffer activities), the following monitoring shall occur:

Permanent cross-sections shall be established to ensure that the same locations are used each monitoring year. A minimum of one cross-section per 1000 linear feet will be required. Total number required will vary depending on project length and complexity. Additional cross-sections may be required to show areas where aggradation, degradation, erosion, and mid-channel bars have developed.

The following will be documented at each cross-section:

- Ground level photographs shall be provided with each monitoring report for the purpose of documenting vegetation and river stability. The photographs will be taken annually during November or December of that monitoring year at representative cross-sections and will clearly show the channel upstream and downstream, the riparian buffer area, and each river bank.
- Cross-sectional measurements shall include riverbanks, riverbed, water surface, bankfull, and adjacent floodplain elevations.
- The same cross section for all previous monitoring years will be overlain on this cross section.

2. River Enhancement - For the linear footage of river with river enhancement activities (as defined in Appendix C), the following monitoring will occur in addition to those outlined for River Preservation areas:

Permanent cross-sections shall be established to ensure that the same locations are used each monitoring year. Representative cross-sections (with permanent markers established during the first monitoring interval) will be surveyed at intervals on a representative sample of riffles and pools. The total number required will vary depending on project length and complexity. Additional cross-sections may be required to show areas where aggradation, degradation, erosion, and mid-channel bars have developed.

a. Sample plots for river bank vegetation (10 square feet in size) shall be located on each bank 100 feet upstream or downstream of each cross-section where riverbank plantings were completed. Sampling shall be conducted in accordance with Appendix D.

b. Beginning with Year 2, The U.S. Forest Service Stream Reach Inventory and Channel Stability Evaluation (Pfankuch, 1975) will be performed at each permanent cross-section and additional locations to provide a representative assessment.

3.River Enhancement with Structures: Photo documentation will be provided for each structure, regardless of type, depicting the full width, length, and landscape position so that all portions of the structure are visible. For the linear footage of river with river enhancement with structures activities (as defined in Appendix C), the following monitoring will occur in addition to those outlined for river Preservation and river Enhancement areas:

- a. Each instream structure shall have the following data collected:
 - i. Photographs documenting structural integrity and function
 - ii. Surveyed profile documenting invert elevation

APPENDIX E

Success Criteria

The Trustees and the BCC will use best professional judgment, visual observations and monitoring reports to evaluate attainment of success criteria and in determining whether part or the entire project is successful or whether corrective actions are warranted. Success will be determined on a plot, well, field, or cell basis. Presenting averages or means of plot data across a project is not satisfactory to demonstrate success. Any means or averages of plot data must apply to distinctly homogenous areas, with sampling conducted on a stratified random basis and sampling intensity shall be sufficient to calculate means and the coefficient of variation. The following criteria will be used to assess project success:

- 1. Submittal of required documentation, including monitoring reports and as-built drawings.
 - 2. In Restoration Project, including Buffer areas,
 - a. The final monitoring report (Year 10) shall document that all preserved areas, including Buffers are intact in their approved condition
 - b. No more than 5% aerial cover over the entire preservation area and/or individual areas no larger than 1/4 acre in size beyond that identified in the baseline evaluation of the preservation areas may be made up by invasive species such as Typha latifolia, Phragmites australis, Lonicera japonica, Pueraria lobata, or Ailanthus altissima. Any deviation from this standard must be agreed upon by the Trustees and the BCC. Invasive species are identified on the Virginia Department of Conservation and Recreation's Invasive Alien Plant list. This list of invasive plants may be found at http://www.dcr.virginia.gov/natural heritage/documents/invlist.pdf

River buffer preservation areas are those portions of the river buffer in which no work, including but not limited to disturbance, grading, clearing, or planting is conducted.

- 3. In Buffer areas,
 - a. A minimum of 400 woody stems of native trees and shrubs per acre (including volunteers) from the top of the river bank landward and/or within the wetland shall be achieved by the end of the first growing season following planting and maintained each monitoring year until canopy coverage is 30%. Canopy coverage shall be at least 30% each monitoring year thereafter. (The number of woody stems per acre may vary under certain circumstances. For example, if invasive species need to be controlled upon implementation of the project, then a lower density may be appropriate in order to mow and/or spray).
 - Native non-invasive herbaceous plant coverage shall be at least 60% by the b. end of the first growing season, and at least 80% each monitoring year thereafter. Any seeds used for plant establishment should conform to the Virginia Seed Law (Sections 3.1-262 Code of Virginia) and Virginia Seed Regulations (2 VAC 5-290-10 et seq.) and shall be free of tall fescue, Bermuda grass, and other allelopathic turf grass species, as well as plant species on the Virginia Department of Conservation and Recreation's Invasive Alien Plant List.
 - c. No more than 5% aerial cover per 500 linear foot river segment, and/or buffer cell, field, or block may be made up by invasive species such as Typha latifolia, Phragmites australis,

Lonicera japonica, Pueraria lobata, or Ailanthus altissima. Any deviation from this standard must be agreed upon by the Trustees and the BCC. Invasive species are identified on the Virginia Department of Conservation and Recreation's Invasive Alien Plant list. This list of invasive plants may be found at http://www.dcr.virginia.gov/natural heritage/documents/invlist.pdf

d. The Year 5 and the final monitoring report (typically Year 10) shall contain documentation by cell, field, or block that demonstrates that all vegetation within the buffer area is healthy and thriving and the average tree height of all surviving trees within sample plots are at least 5 feet in height.

5. River Success Criteria

It is important to note that this is not a standard set of criteria to be placed on all projects. The overall goal for the river compensation is to ensure that the dimension, pattern, and profile of the river enhancement and restoration areas: 1) remain within the natural range of variability present in the reference data obtained for the design; 2) remain stable; 3) exhibit appropriate habitat diversity; and 4) have healthy viable riparian buffers.

The Trustees and the BCC will use best professional judgment, visual observations and monitoring reports to evaluate attainment of success criteria and in determining whether part or the entire project is successful or whether corrective actions are warranted.

RIVER ENHANCEMENT

For the linear footage of river with river enhancement activities, the following success criteria will apply:

River Reach Stability

The analysis of the riverbank from the top of the bank to the ordinary high water mark shall indicate a significant amount of natural protection to prevent riverbank erosion that could jeopardize the stability of the riverbank or the river reach.

The following measurements will be used to aid in making this determination each monitoring year:

1. Where riverbank plantings were undertaken: The numbers of live stakes, planted, or volunteer woody species providing bank stabilization from the top of bank to ordinary high water mark shall be at least 1 living stem per 50 square feet per river edge along the bank by the end of the first growing season following planting and maintained each monitoring year until canopy coverage is 50% for any identified reach. Canopy coverage shall be at least 50% each monitoring year thereafter.

2 Native non-invasive herbaceous plant coverage shall be at least 80% by the end of the first growing season, and at least 80% each monitoring year thereafter, until canopy cover exceeds 30%. Any seeds used for plant establishment should conform to Virginia Seed Law (Sections 3.1-262 Code of Virginia) and Virginia Seed Regulations (2 VAC 5-290-10 et. seq) and shall be free of tall fescue, Bermuda grass, and other allelopthic turf grass species, as well as plant species on the Virginia Department of Conservation and Recreation's Invasive Alien Plant List. 3 The U.S. Forest Service Stream Reach Inventory and Channel Stability Evaluation (Pfankuch, 1975) rating shall be "Good" each monitoring year, beginning with Year 2.

(c) RIVER ENHANCEMENT WITH STRUCTURES

For the linear footage of river with river enhancement with structures activities the following success criteria will apply:

Structures

The analysis of each instream structure shall indicate that it is performing its intended function, and not adversely affecting the river. The following measurements will be used to aid in making this determination each monitoring year:

- 1. Absence of under cutting, washing around, or erosion of the bank or riverbed associated with any instream structure, excluding any minor channel scour within the thalweg immediately downstream of a structure caused by its intended redirection of flow.
- 2. The invert elevation (controlling elevation) of the header rocks or logs of any vane, j-hook, cross-vane, W-weir, or other structure shall not vary more than 0.2 feet from the approved as-built.