

Vast Archaeological Landscape Revealed by Airborne LiDAR at Nan Madol World Heritage Site
Implications for Sustainable Site Conservation and Outstanding Universal Value
Douglas C. Comer, Ph.D., President, CSRM Foundation



Lidar image of Temwen and Nan Madol


Provides data/information relevant to many issues:

Assessing integrity and vulnerability of islets


Temwen Island landscape features highly reminiscent of complex agricultural fields observed from sixteenth to eighteenth century in Melanesia

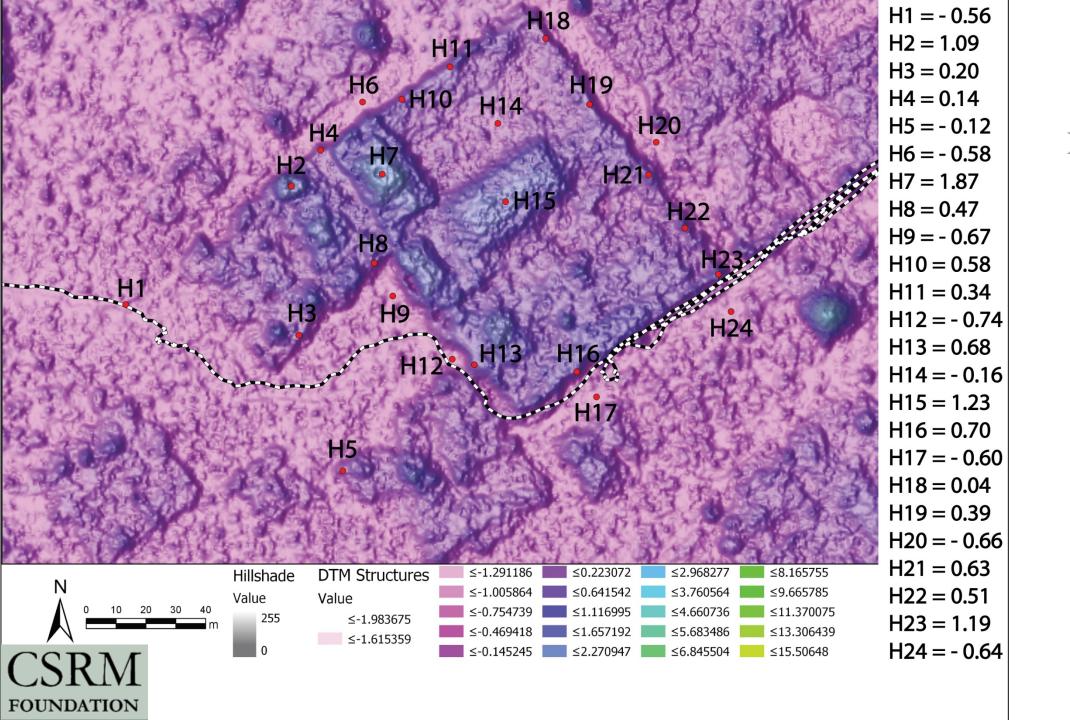
Can be used to

- Develop conservation treatments
- Enrich interpretation
- In many other ways



This is a Colorized Multi-directional Hillshade LiDAR Digital Terrain Model with islets outlines.





Pan Kedira

